DOCKLESS E-SCOOTER AND CYCLE HIRE PARKING TRIAL (ZONES D, E, F AND G)

1. NOTICE IS HEREBY GIVEN that Westminster City Council on **** 202* made the following Orders under section 9 of the Road Traffic Regulation Act 1984, as amended:

- The City of Westminster (D Zone) (No. *) Experimental Order 2023;
- The City of Westminster (Free Parking Places) (Disabled Permit Parking Places) (No. *) Experimental Order 2023;
- The City of Westminster (Free Parking Places) (Police Vehicles) (No. *) Experimental Order 2023;
- The City of Westminster (Loading Bays) (No. *) Experimental Order 2023; and
- The City of Westminster (Motorcycle Parking Places) (No. *) Experimental Order 2023;
- The City of Westminster (Parking Places) (E Zone) (No. *) Experimental Order 2023;
- The City of Westminster (Parking Places) (F Zone) (No. *) Experimental Order 2023;
- The City of Westminster (Parking Places) (G Zone) (No. *) Experimental Order 2023.

2. The general effect of the Orders will be, on an experimental basis, to introduce dockless e-scooter / cycle hire parking places at various locations in Controlled Parking Zones D, E, F and G, as detailed in the Schedule to this Notice. The Schedule also includes details of revisions to current parking and waiting restrictions to facilitate the installation of the e-scooter and cycle hire parking places.

The Orders, which will come into force on **** 202*, and other documents giving 3. more detailed particulars of the Orders are available for inspection until such time as the Orders cease to have effect, at https://westminstertransportationservices.co.uk/notices and, in person by appointment only, at Westminster City Hall, 64 Victoria Street, London, SW1E 6QP, between 9.00 a.m. and 5.00 p.m. on Mondays to Fridays inclusive (except public holidays). Please telephone 07392 bank 191318 or email / tmo.westminster@wsp.com to arrange an appointment.

4. The Orders shall provide that, subject to the provisions of section 10(2) of the Road Traffic Regulation Act 1984, the Council's Head of Parking for the time being, or some person authorised in that behalf by him, may, if it appears to him or that person essential:

- (a) in the interest of the expeditious, convenient and safe movement of traffic;
- (b) in the interest of providing suitable and adequate parking facilities on the highway; or
- (c) for preserving or improving the amenities of the area through which any road affected by the Order runs,

modify or suspend the Orders or the provisions contained therein.

5. Any person desiring to question the validity of the Orders or of any provision contained therein on the grounds that it is not within the relevant powers of the Road Traffic Regulation Act 1984 or that any relevant requirements thereof or any relevant regulations made thereunder have not been complied with in relation to the Orders may,

within six weeks from the date on which the Orders were made, make application for the purpose to the High Court.

6. The Council will consider in due course whether the provisions of the Experimental Orders should be continued in force indefinitely by means of Orders made under sections 6, 45, 46, 49, 63 and 124 of the Road Traffic Regulation Act 1984. Any person may object to the making of the Orders for the purpose of such indefinite continuation within a period of six months, beginning from the date on which the Experimental Orders came into force or, if the Experimental Orders are varied by another Order or modified pursuant to section 10(2) of the 1984 Act, beginning with the date on which the variation or modification or the latest variation or modification comes into force. Any objection must be in writing, stating the grounds on which it is made, and sent to the Council's agents, WSP Traffic Order Team, 3rd Floor, WSP House, 70 Chancery Lane, London, WC2A 1AF, or by email to tmo.westminster@wsp.com quoting reference 8010/LH.

Dated **** 202*

JONATHAN ROWING Head of Parking (The officer appointed for this purpose)

SCHEDULE

Zone	Street	Location	Amendments to existing provisions
D	Atterbury Street	the north-east side, outside Tate Britain	replacing 5 metres of shared-use parking
D	Buckingham Gate	the north-east side, opposite No. 60	replacing 5 metres of single yellow line waiting restrictions and 5 metres of e-scooter parking
D	Carteret Street	the east side, adjacent to Broadway House, Tothill Street	replacing 5 metres of e-scooter parking
D	Causton Street	the north-east side, outside Causton Street Playground	replacing 5.5 metres of "White Badge" disabled person's personal parking
D	Cureton Street	the north-east side, outside Lawrence House	replacing 5 metres of residents' parking
D	Francis Street	the north-west side, opposite Block A, Peabody Estate	replacing 5 metres of single yellow line waiting restrictions
D	Fynes Street	the south-west side of the island site outside No. 1 Vincent Square	replacing 4.5 metres of residents' parking
D	Herrick Street	the south-east side, opposite Ruskin House	replacing 5 metres of shared-use parking
D	Horseferry Road	the south side, outside St. John's Gardens	replacing 5 metres of residents' parking
D	Howick Place	the north side, outside No. 10	replacing 2.5 metres of e-scooter parking

Zone	Street	Location	Amendments to existing provisions
D	Marsham Street	the east side, outside No. 27	replacing 5 metres of motorcycle parking
D	St. Ann's Street	the east side, south of Abbey Orchard Street	replacing 4 metres of e-scooter parking
D	Vincent Square	the north-east side of the south-western arm, opposite Udall Street	replacing 5 metres of residents' parking
		the south-west side of the north-eastern arm, opposite No. 76	replacing 5 metres of e-scooter parking
E	Berkeley Square	the garden side of the north- eastern arm, opposite Nos. 8 and 10	replacing 7.6 metres of single yellow line waiting restrictions
E	Carlton House Terrace	the north-west side, opposite No. 9	replacing 4.8 metres of shared-use parking (2 bays)
E	Charles II Street	the north-west side, opposite No. 29	replacing 5 metres of pay-by-phone parking
E	Curzon Street	the south-east side, at its junction with Curzon Square	replacing 5 metres of e-scooter parking
E	Lumley Street	the south-west side, opposite No. 1	replacing 5 metres of residents' parking
E	New Bond Street	the south-west side, outside Nos. 101 and 102	replacing 5 metres of loading bay
E	New Burlington Street	the south-east side, outside Nos. 10 to 12	replacing 5 metres of single yellow line waiting restrictions
E	North Row	the south-east side, adjacent to No. 115 Park Street	replacing 6 metres of "White Badge" disabled person's personal parking
		the south-east side, outside North Row Buildings	replacing 5.6 metres of "White Badge" disabled person's personal parking
E	Old Burlington Street	the north-east side, outside Nos. 14 and 15	replacing 15 metres of police parking
E	South Street	the north-west side, outside Nos. 43 and 45	replacing 5 metres of residents' parking
E	St. James's Square	the south-east side of the south-eastern arm, outside No. 22a	replacing 5 metres of residents' parking
E	St. James's Street	the north-east side, outside the steps to Smithson Plaza	replacing 5 metres of e-scooter parking
E	Upper Grosvenor Street	the north-west side, adjacent to No. 37 Park Street	replacing 5 metres of shared-use parking
F	Aybrook Street	the west side, outside No. 38	replacing 5 metres of residents' parking
F	Bolsover Street	the south-west side, outside No. 69	replacing 5 metres of single yellow line waiting restrictions

Zone	Street	Location	Amendments to existing provisions
F	Bryanston Square	the north-east side of the south-western arm, opposite No. 28	replacing 6 metres of residents' parking
F	Cabbell Street	the south-west side, outside No. 16	replacing 5 metres of single yellow line waiting restrictions
F	Chandos Street	the south-west side, adjacent to No. 9 Cavendish Square	replacing 5 metres of e-scooter parking
F	Chiltern Street	the south-west side, outside the Holmes Hotel, No. 83	replacing 5 metres of single yellow line waiting restrictions
F	Devonshire Street	the south-east side, outside No. 38	replacing 5 metres of motorcycle parking
F	Hyde Park Street	the west side, outside No. 1	replacing 5 metres of single yellow line waiting restrictions
F	John Prince's Street	the south-west side, opposite Great Castle Street	replacing 15 metres of double yellow line "at any time" waiting restrictions
F	Kendal Street	the south-east side, outside No. 56	replacing 4 metres of motorcycle parking and 1 metre of single yellow line waiting restrictions
F	Langham Street	the north side, outside No. 27, Van Dyck Mansion	replacing 5 metres of e-scooter parking
F	Manchester Square	the garden side of the south- western arm, opposite Fitzhardinge Street	replacing 2 metres of single yellow line waiting restrictions and 3 metres of residents' parking
F	Market Place	the south-east side, outside No. 30	replacing 5 metres of e-scooter parking
F	Montagu Street	the north-east side, opposite Nos. 13 and 14	replacing 5 metres of e-scooter parking
F	Newman Street	the north-east side, outside No. 20	replacing 5 metres of single yellow line waiting restrictions
F	Norfolk Crescent	the east side of the crescent arm, opposite Nos. 34 and 35	replacing 4.5 metres of e-scooter parking
F	Ogle Street	the north-east side, opposite No. 6	replacing 5 metres of single yellow line waiting restrictions
F	Old Cavendish Street	the north-east side, outside No. 4	replacing 3 metres of double yellow line "at any time" waiting restrictions and 2 metres of single yellow line waiting restrictions
		the south-eastern extremity, outside No. 4	replacing 5 metres of e-scooter parking
F	Old Quebec Street	the north-east side, outside No. 30	replacing 4.2 metres of e-scooter parking
F	Portland Place	the west side of the central island, opposite No. 21	replacing 5 metres of residents' parking
		the west side of the central island, opposite No. 73	replacing 5 metres of e-scooter parking

Zone	Street	Location	Amendments to existing provisions	
F	Portman Square	the south-east side, opposite Nos. 12 to 14	replacing 5 metres of e-scooter parking	
F	Rodmarton Street	the north-east side, outside Nos. 42 and 43	replacing 5.5 metres of "White Badge" disabled person's persona parking	
F	Seymour Street	the south-east side, outside Nos. 63 to 79	replacing 5 metres of double yellow line "at any time" waiting restrictions	
F	Stratford Place	the south-west side, outside Nos. 17 to 20	replacing 5 metres of e-scooter parking	
F	Thayer Street	the east side, adjacent to West London Mission of the Methodist Church	replacing 3.5 metres of e-scooter parking	
F	Wells Street	the north-east side, adjacent to Mortimer House, Nos. 37- 43 Mortimer Street	replacing 5 metres of motorcycle parking (the motorcycle parking place will be extended north- westward by 3 metres)	
F	Wigmore Street	the north-west side, outside No. 128	replacing 5 metres of residents' parking	
F	Winsley Street	the west side, 15.5 metres north of Oxford Street	replacing 7 metres of single yellow line waiting restrictions	
G	Bedfordbury	the west side, outside Nos. 2 and 3	replacing 5 metres of single yellow lines	
G	Floral Street	the south-east side, opposite No. 50	replacing 5 metres of double yellow line "at any time" waiting restrictions	
G	Garrick Street	the north-east side, outside No. 22	replacing 4.6 metres of e-scooter parking	
G	Great Marlborough Street	the south-east side, outside No. 47	replacing 5 metres of e-scooter parking	
G	Ingestre Place	the south-west side, outside No. 16	replacing 1 metre of residents' parking and 4 metres of double yellow line "at any time" waiting restrictions (the residents' parking place will be extended south- eastward by 1 metre)	
G	Kemble Street	the south-east side, 5.5 metres south-west of Kemble Street	replacing 5 metres of residents' parking	
G	Lincoln's Inn Fields	the north-west side, opposite The Marshall Building No. 44	replacing 2.3 metres of e-scooter parking and 1.8 metres of single yellow line waiting restrictions	
G	Little Newport Street	the north side, outside No. 8	replacing 3 metres of cycle stands and 2 metres of double yellow line "at any time" waiting restrictions (the cycle stands will be relocated westward by 3 metres)	
G	Long Acre	the north-west side, opposite Covent Garden Station	replacing 5 metres of goods vehicle loading bay	

Zone	Street	Location	Amendments to existing provisions	
G	Mercer Street	the north-east side, adjacent to No. 5 Mercer Walk	replacing 5 metres of double yellow line "at any time" waiting restrictions	
G	Northumberland Avenue	the north-east side, outside Nos. 17 to 21	replacing 5 metres of e-scooter parking	
G	Old Compton Street	the south-east side, adjacent to No. 99a Charing Cross Road	replacing 6.5 metres of residents' parking	
G	Oxendon Street	the south-west side, adjacent to No. 9 Orange Street	replacing 5 metres of residents' parking	
G	Panton Street	the north-west side, 9.5 metres south-west of Whitcomb Street	replacing 5 metres of double yellow line "at any time" waiting restrictions	
G	Portugal Street	the north-west side, opposite Carey Street	replacing 2.5 metres of cycle hangar and 2.5 metres of double yellow line "at any time" waiting restrictions (the cycle hangar will be relocated eastward by 2.5 metres)	
G	Robert Street	the north-east side, 2 metres south-east of John Adam Street	replacing 5 metres of residents' parking	
G	Sherwood Street	the north-east side, outside No. 12	replacing 5 metres of double yellow line "at any time" waiting restrictions	
G	Soho Square	the garden side of the north- western arm, opposite Soho Street	replacing 4 metres of e-scooter parking	
		the garden side of the south- eastern arm, immediately south-west of the garden entrance	replacing 2.3 metres of residents' parking (one bay)	
		the garden side of the south- western arm, opposite Carlisle Street	replacing 2.3 metres of residents' parking (one bay)	
G	St. Martin's Lane	the east side, outside No. 31	replacing 2 metres of motorcycle parking and 3 metres of double yellow line "at any time" waiting restrictions	
G	Tavistock Street	the north-west side, outside No. 2	replacing 2 metres of double yellow line "at any time" waiting restrictions	
G	Upper St. Martin's Lane	the east side, adjacent to No. 143 Long Acre	replacing 4.8 metres of double yellow line "at any time" waiting restrictions	
G	Warwick Street	the south-west side, outside Nos. 46 to 49	replacing 5 metres of single yellow lines waiting restrictions	
G	Wellington Street	the south-west side, outside the Lyceum Theatre	replacing 5 metres of loading area	

CITY OF WESTMINSTER

DOCKLESS E-SCOOTER AND CYCLE HIRE PARKING TRIAL (ZONES D, E, F AND G)

The City of Westminster (D Zone) (No. *) Experimental Order 2023 The City of Westminster (Free Parking Places) (Disabled Permit Parking Places) (No. *) Experimental Order 2023 The City of Westminster (Free Parking Places) (Police Vehicles) (No. *) Experimental Order 2023 The City of Westminster (Loading Bays) (No. *) Experimental Order 2023 The City of Westminster (Motorcycle Parking Places) (No. *) Experimental Order 2023 The City of Westminster (Parking Places) (E Zone) (No. *) Experimental Order 2023 The City of Westminster (Parking Places) (F Zone) (No. *) Experimental Order 2023 The City of Westminster (Parking Places) (G Zone) (No. *) Experimental Order 2023

Statement of Reasons

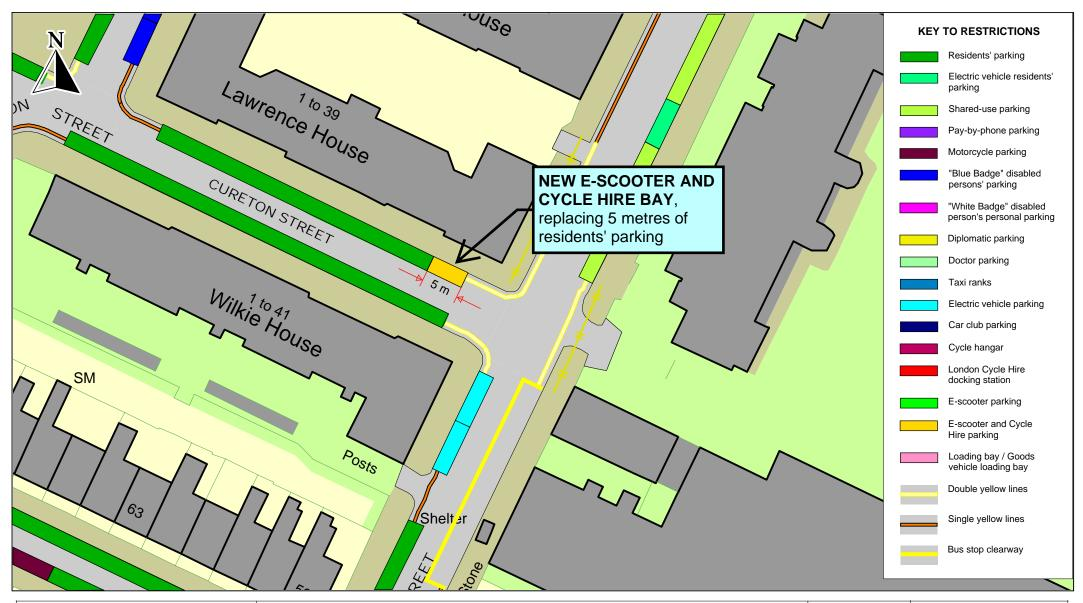
Dockless cycle hire bikes and e-scooters can offer a convenient option for those that work, live or visit the city. However, there are significant concerns regarding rider and pedestrian safety and dockless vehicles cluttering footways. Dockless cycle hire bikes can currently be left almost anywhere, obstructing footways and creating potential hazards or obstructions.

The introduction of dockless e-scooter / cycle hire bays will improve on-street dockless vehicle parking management and reduce the risk of the unauthorised dockless bikes left around the city's footways.

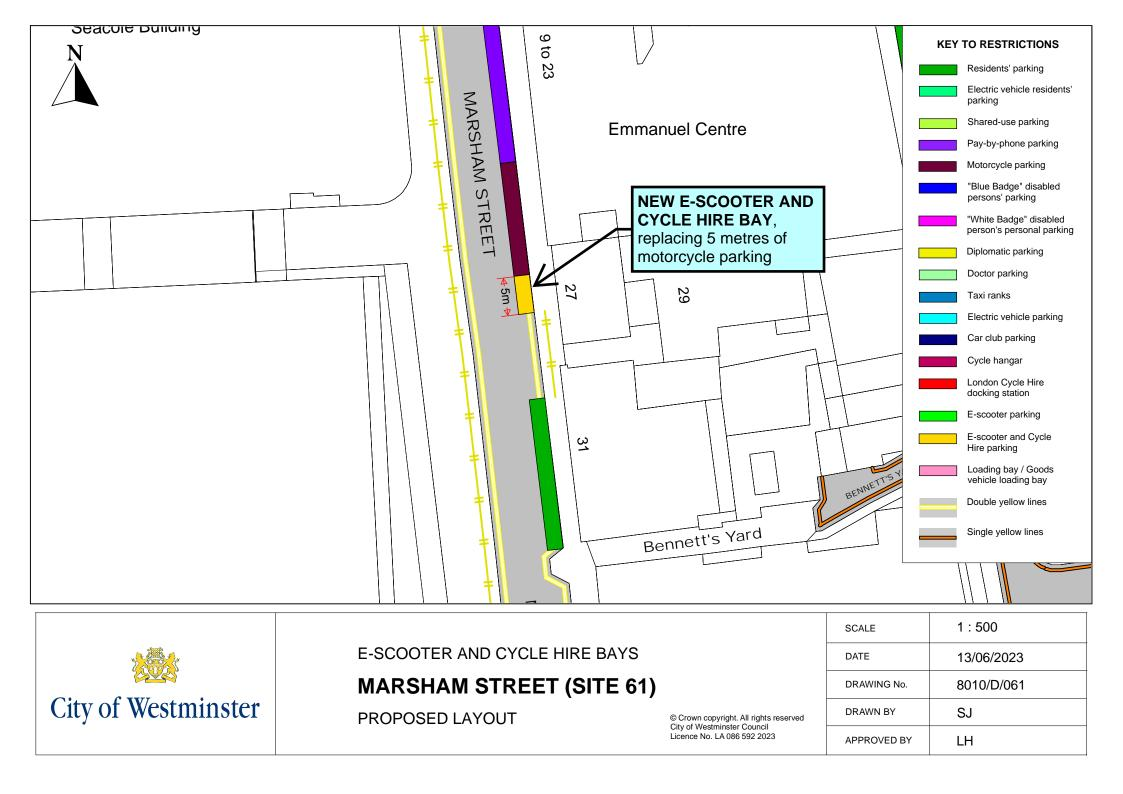
Improved accessibility to dockless e-scooter and cycle hire schemes will encourage a shift from motor vehicles to cleaner journeys, improving air quality and increase active travel, thereby improving public health.

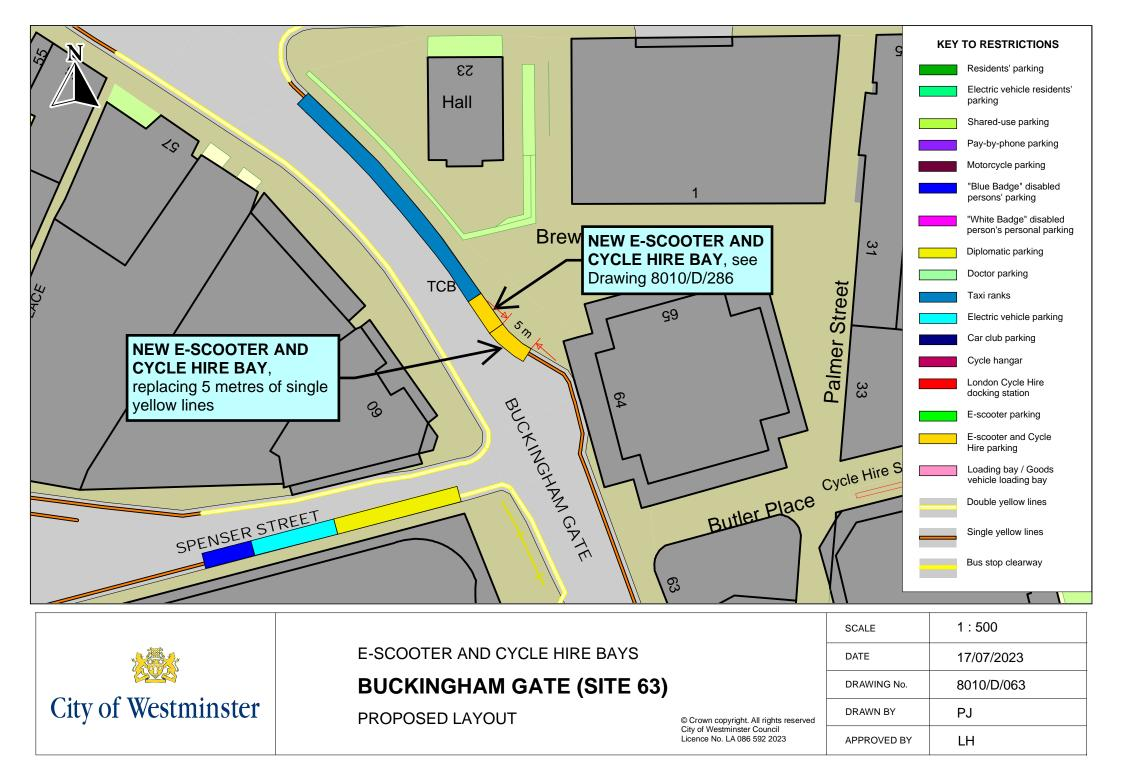
The measures will be introduced on an experimental basis so that their operation and impact on the surrounding area can be monitored and, if necessary, suspended or modified without delay.

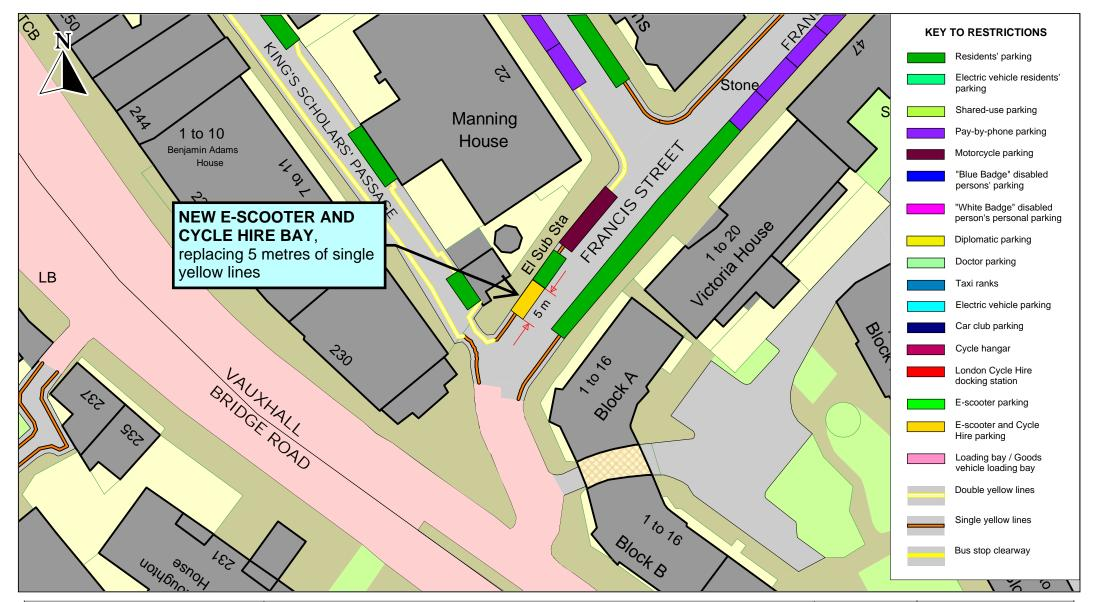
In due course, the City Council will consider whether to retain the experimental measures on a permanent basis.



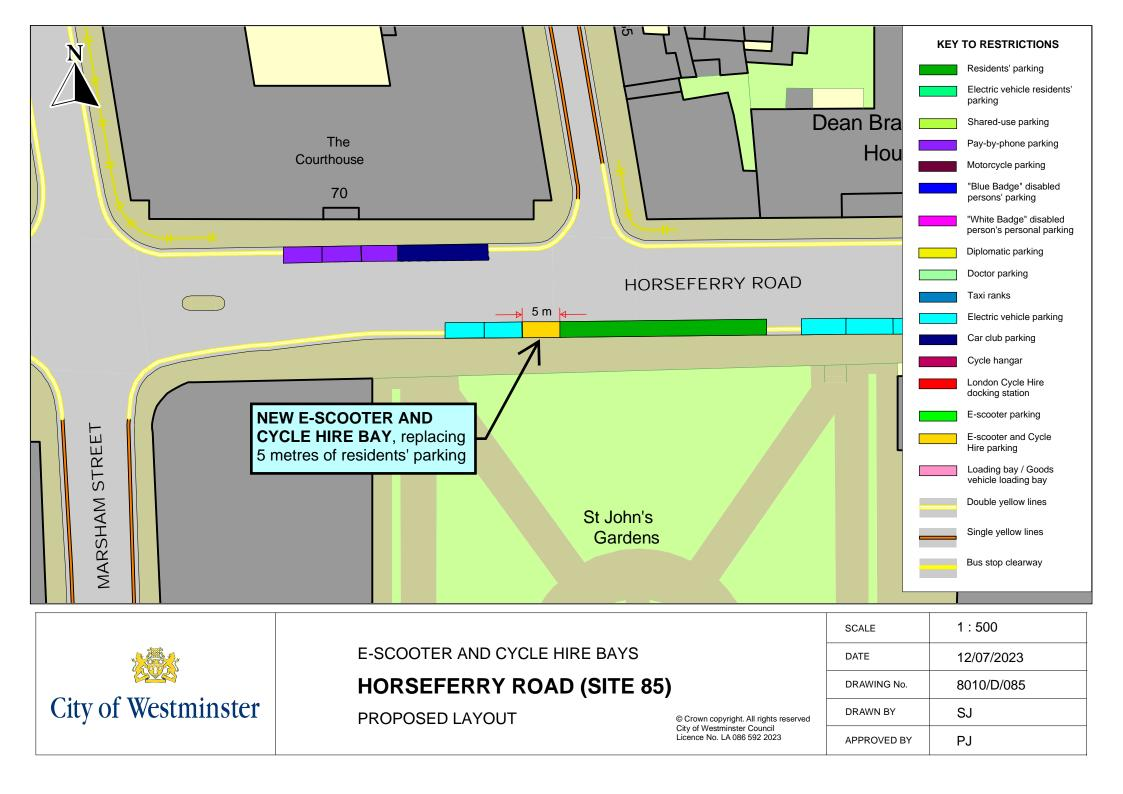
			SCALE	1 : 500
	E-SCOOTER AND CYCLE HIRE BAYS		DATE	16/06/2023
City of Westminster	CURETON STREET (SITE 59)		DRAWING No.	8010/D/059
	PROPOSED LAYOUT		DRAWN BY	SJ
		© Crown copyright. All rights reserved City of Westminster Council Licence No. LA 086 592 2023	APPROVED BY	PJ

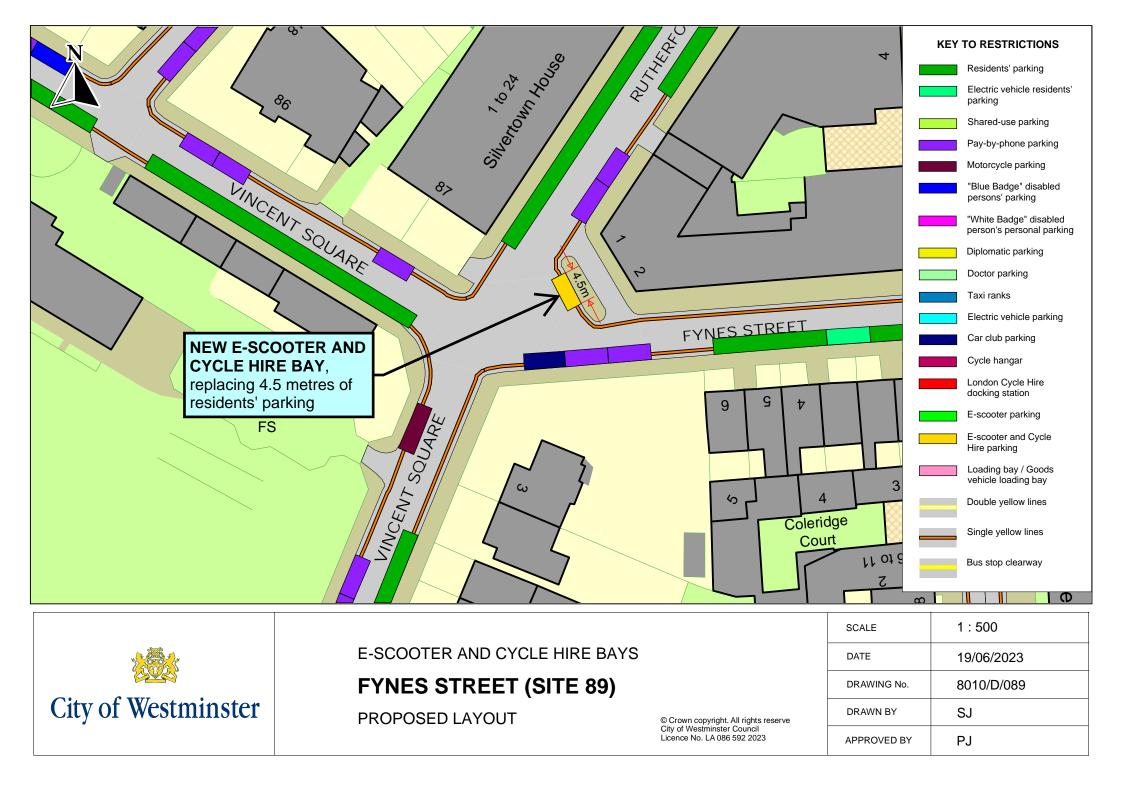


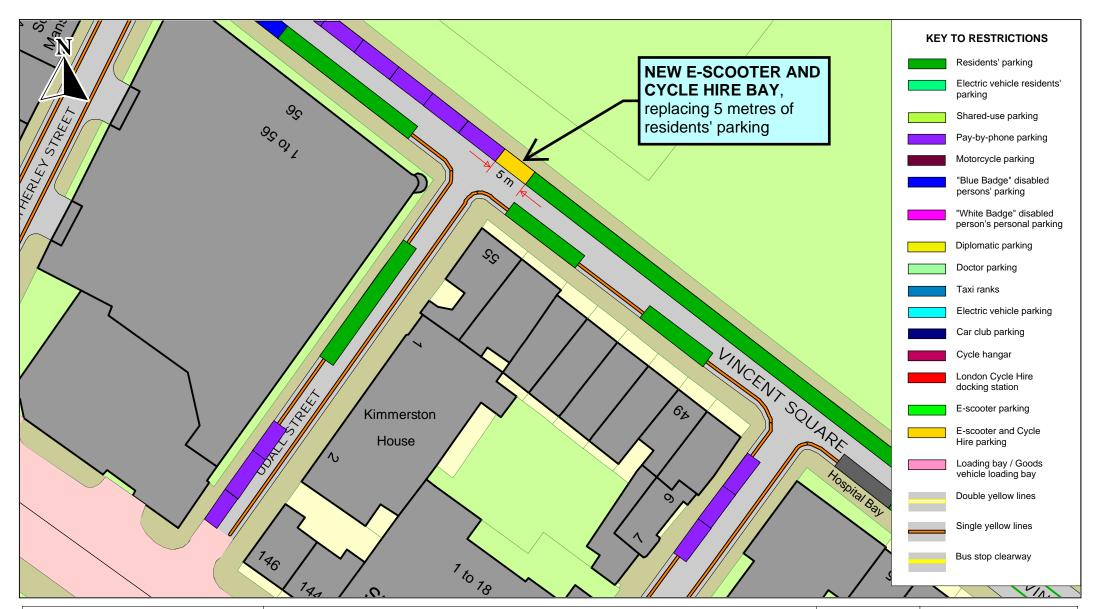




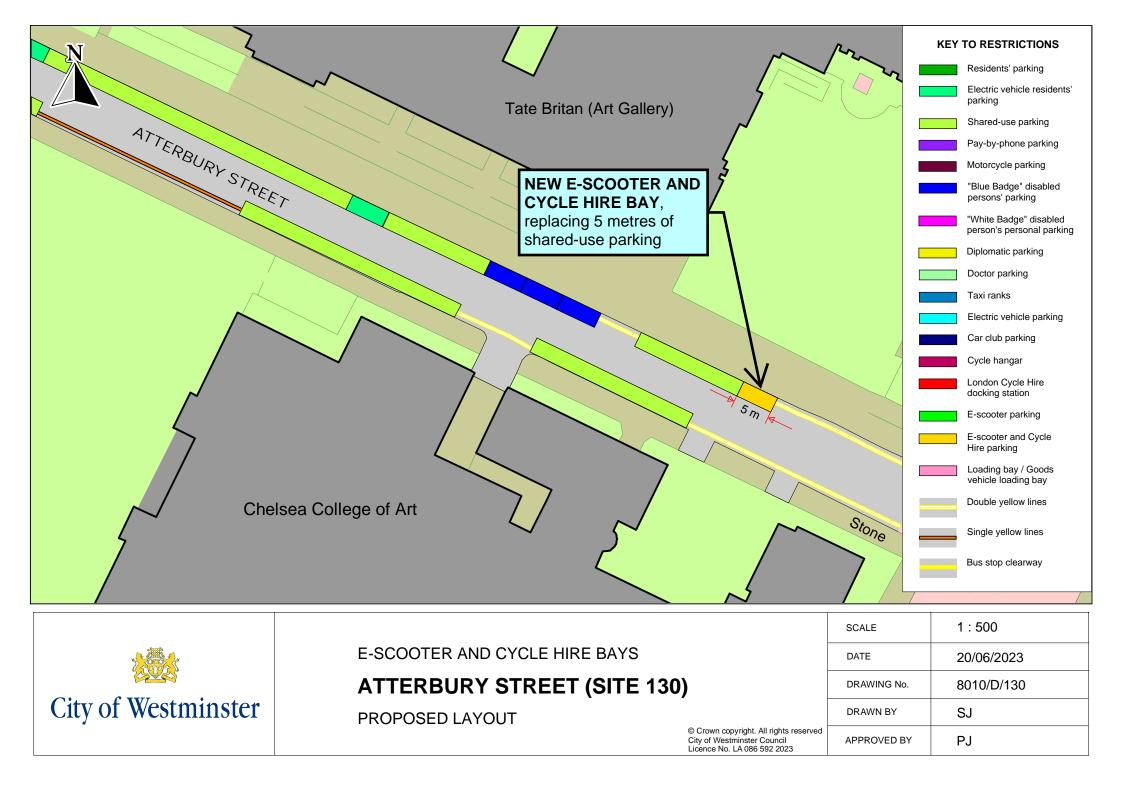
			SCALE	1 : 500
	E-SCOOTER AND CYCLE HIRE BAYS		DATE	16/06/2023
	FRANCIS STREET (SITE 64)		DRAWING No.	8010/D/064
City of Westminster	PROPOSED LAYOUT		DRAWN BY	SJ
		© Crown copyright. All rights reserved City of Westminster Council Licence No. LA 086 592 2023	APPROVED BY	PJ

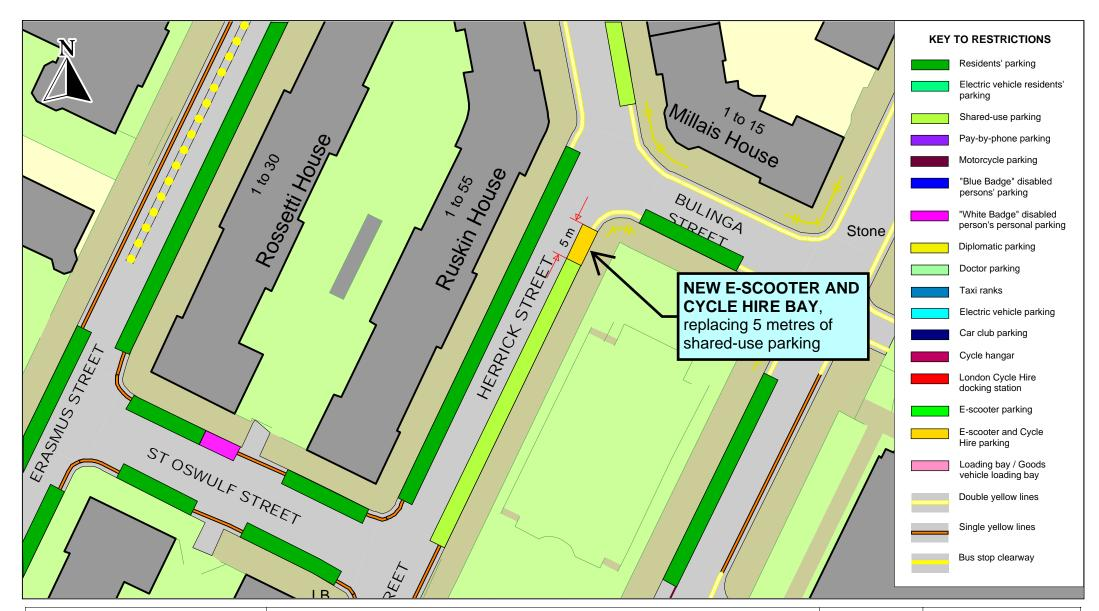




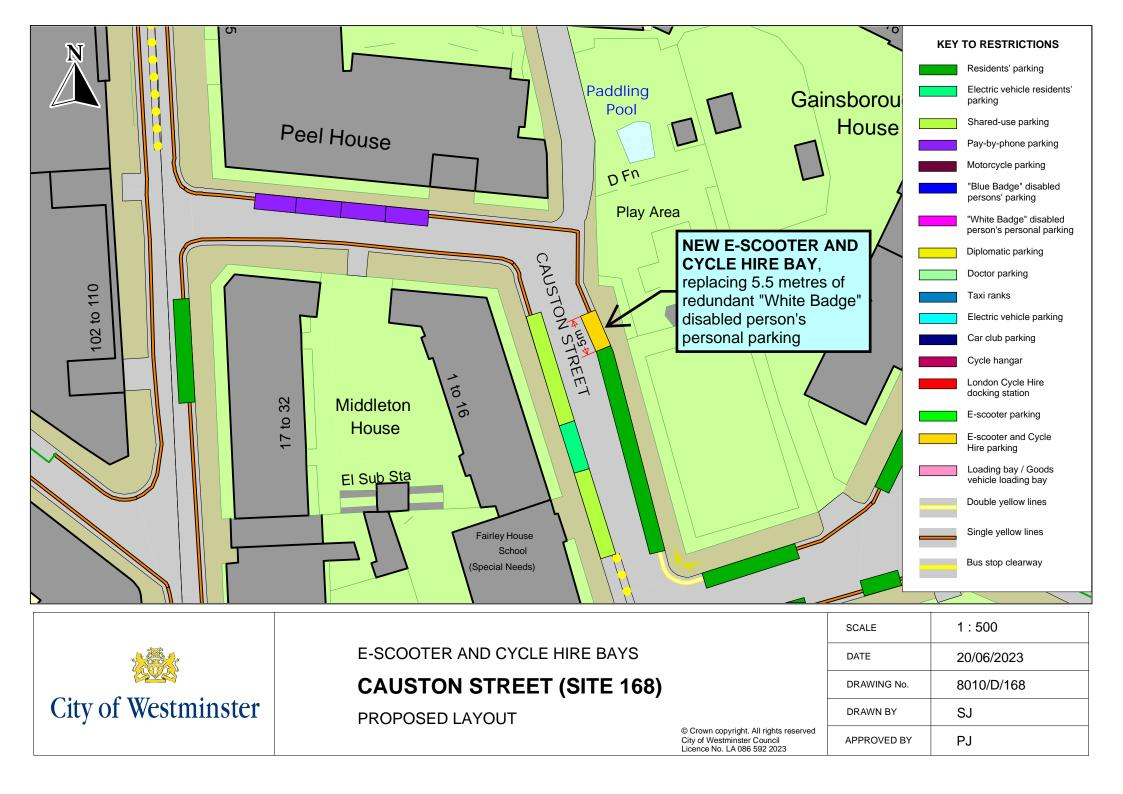


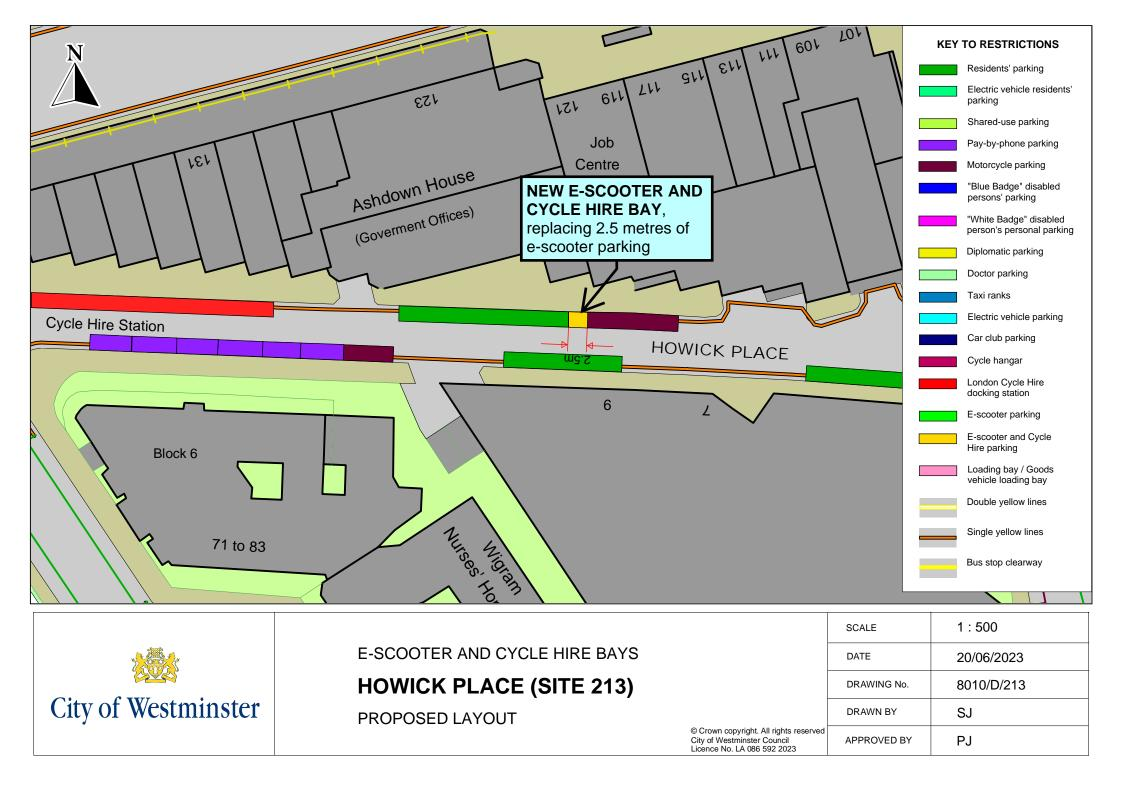
			SCALE	1 : 500
	E-SCOOTER AND CYCLE HIRE BAYS		DATE	20/06/2023
	VINCENT SQUARE (SITE 91)		DRAWING No.	8010/D/091
City of Westminster	PROPOSED LAYOUT		DRAWN BY	SJ
		© Crown copyright. All rights reserved City of Westminster Council Licence No. LA 086 592 2023	APPROVED BY	PJ

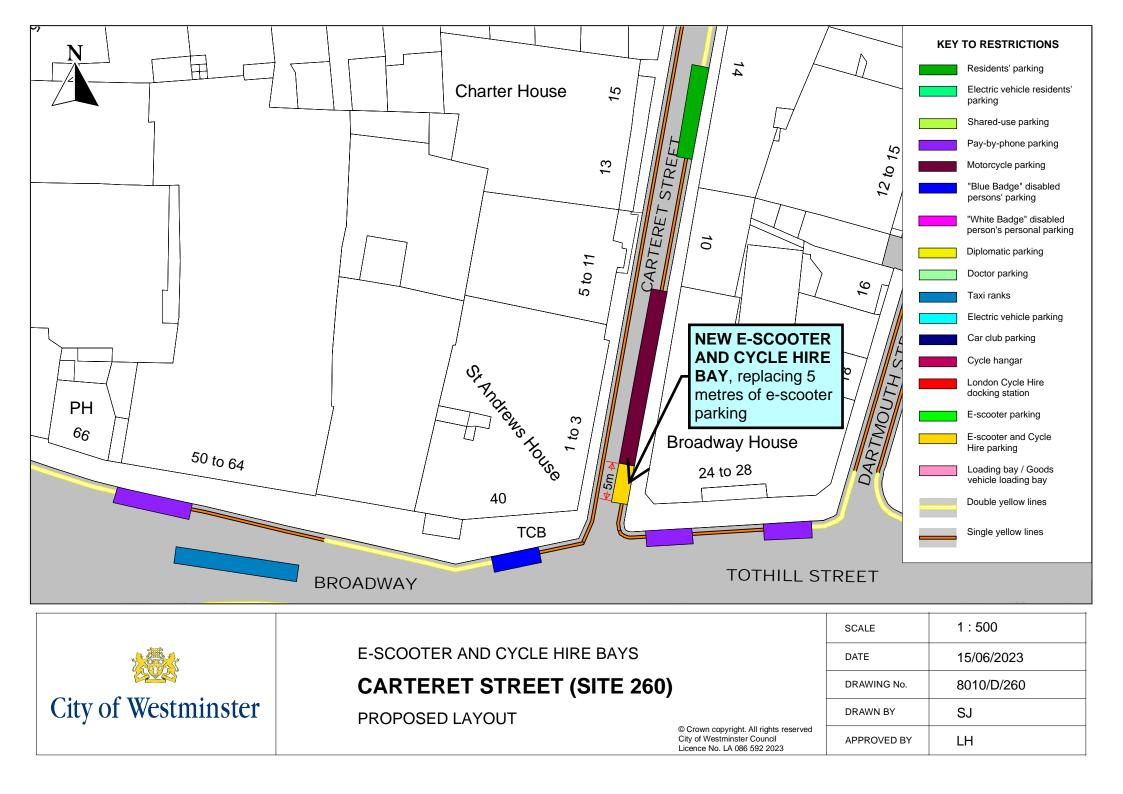


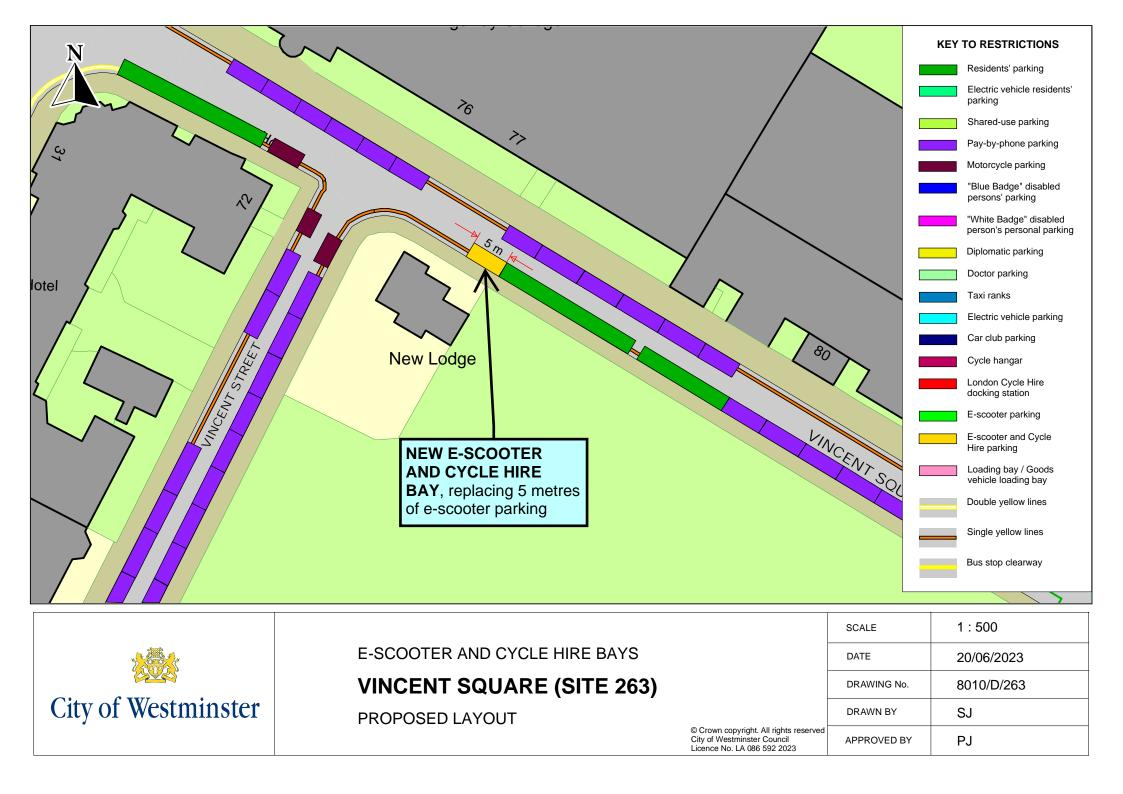


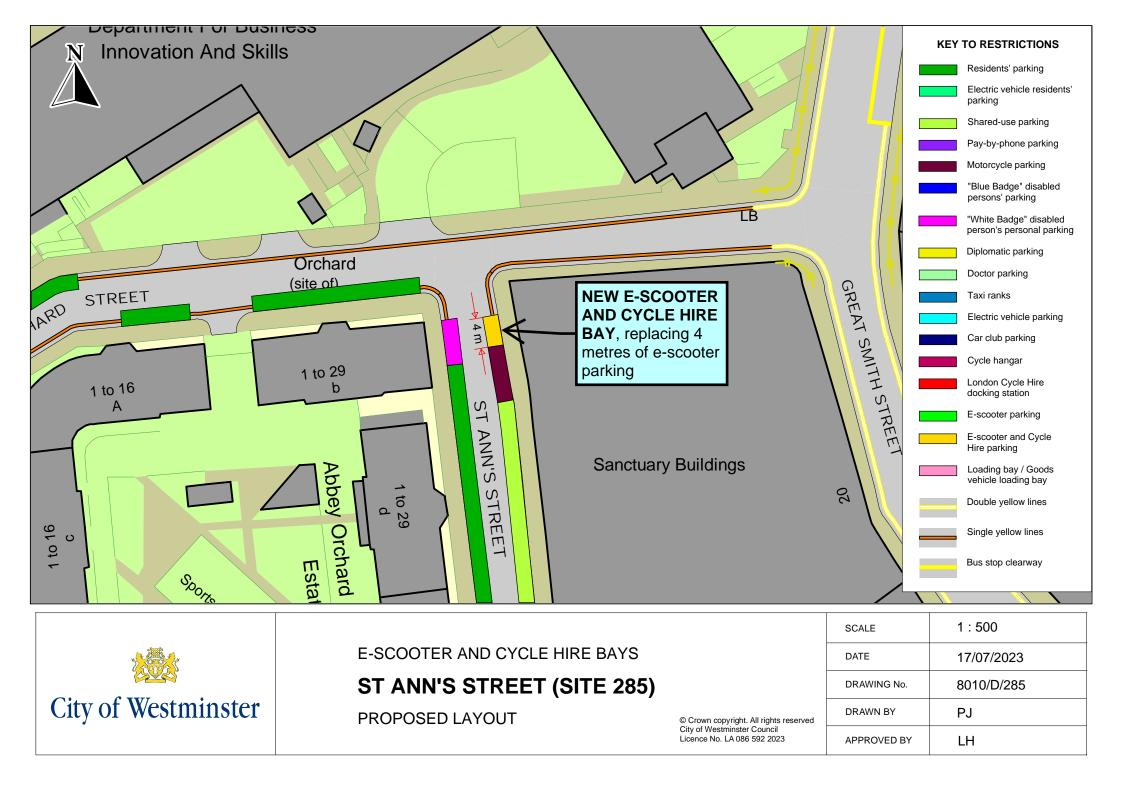
			SCALE	1 : 500
	E-SCOOTER AND CYCLE HIRE BAYS		DATE	20/06/2023
	HERRICK STREET (SITE 131)		DRAWING No.	8010/D/131
City of Westminster	PROPOSED LAYOUT		DRAWN BY	SJ
		© Crown copyright. All rights reserved City of Westminster Council Licence No. LA 086 592 2023	APPROVED BY	PJ

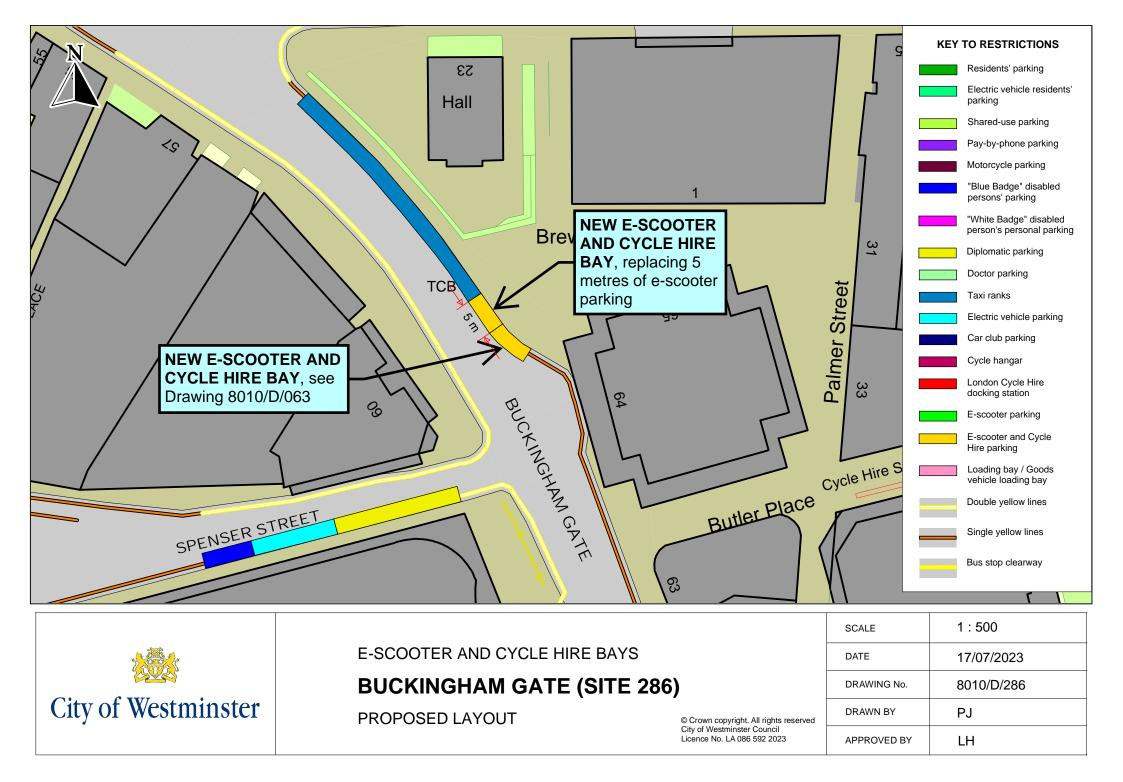


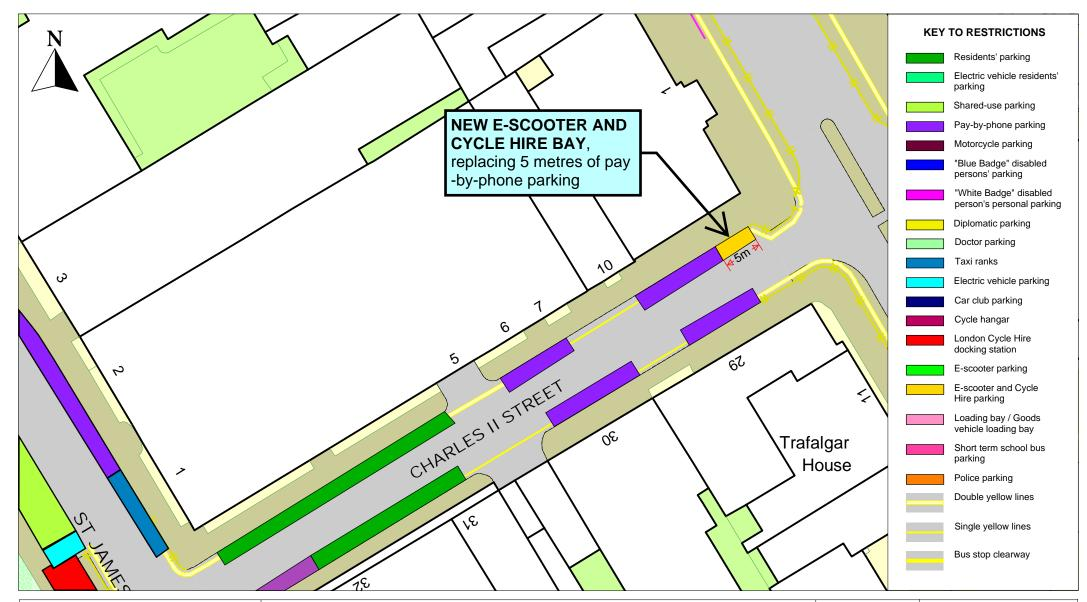




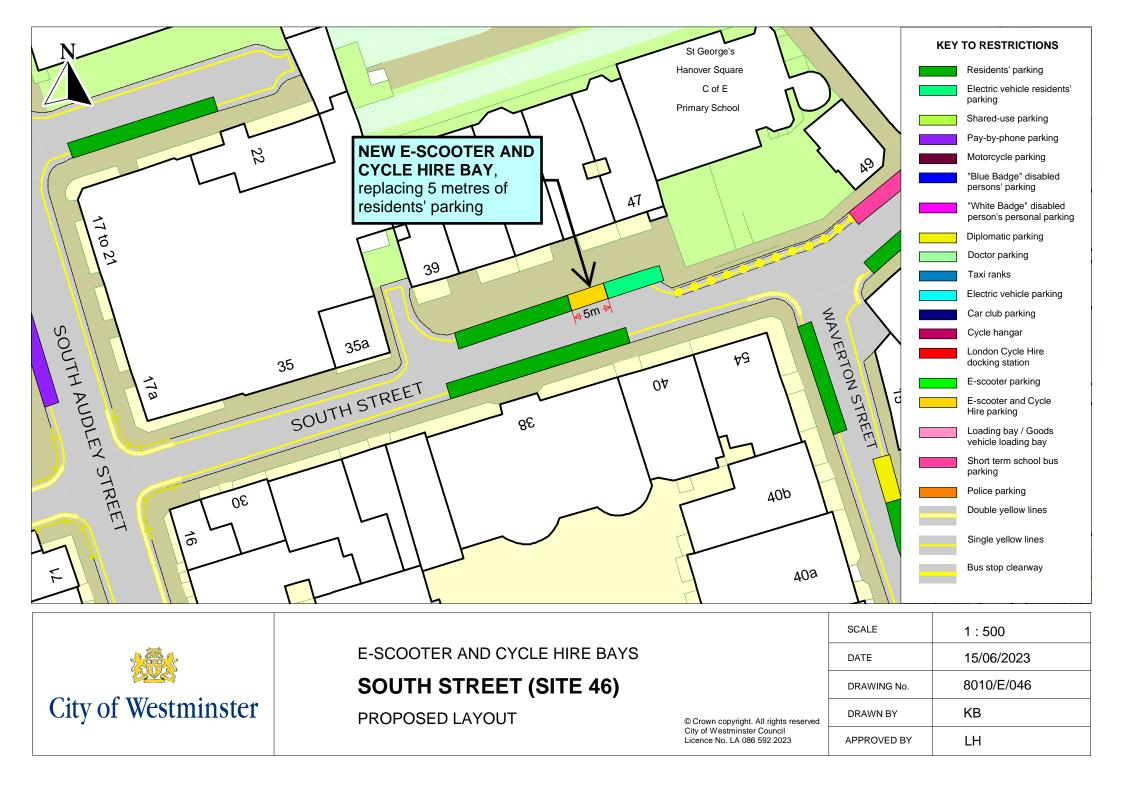


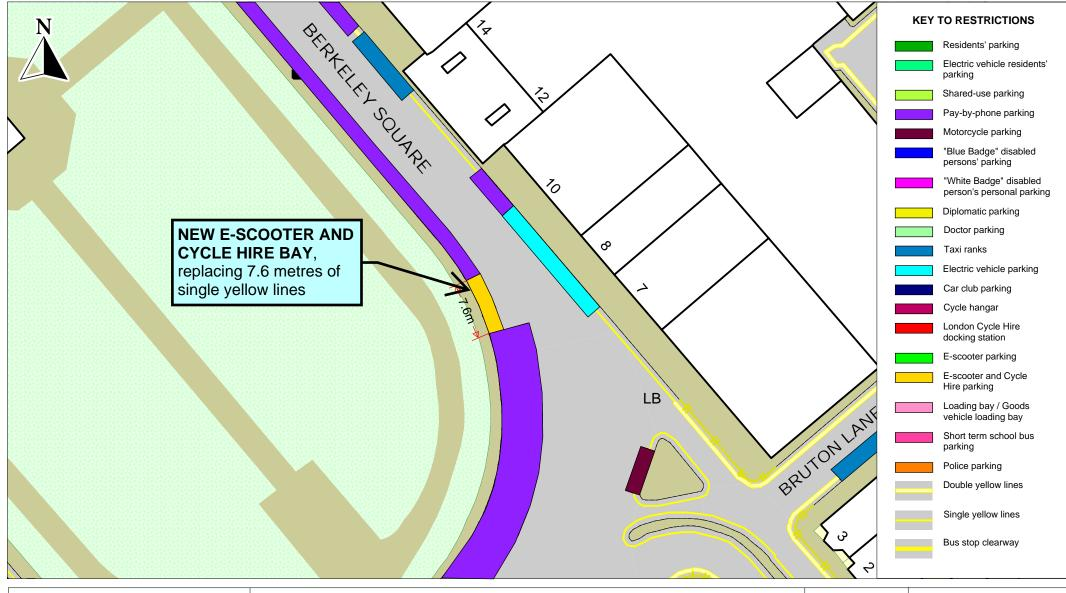




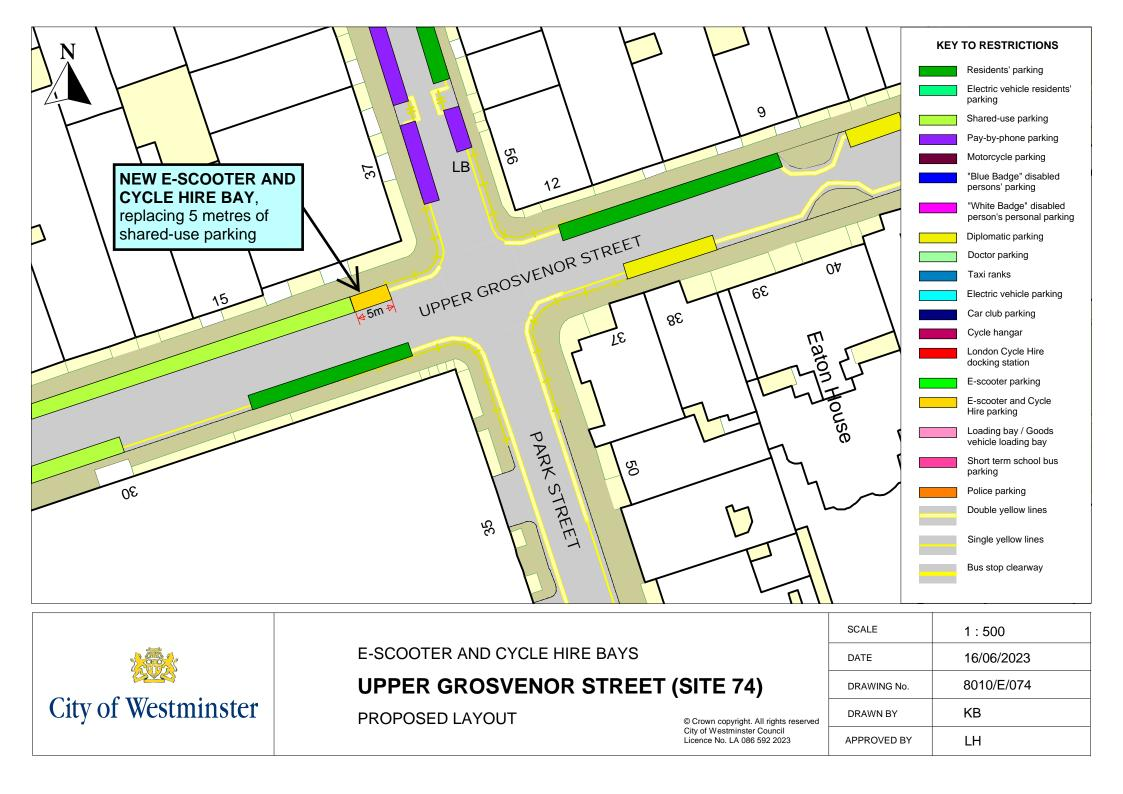


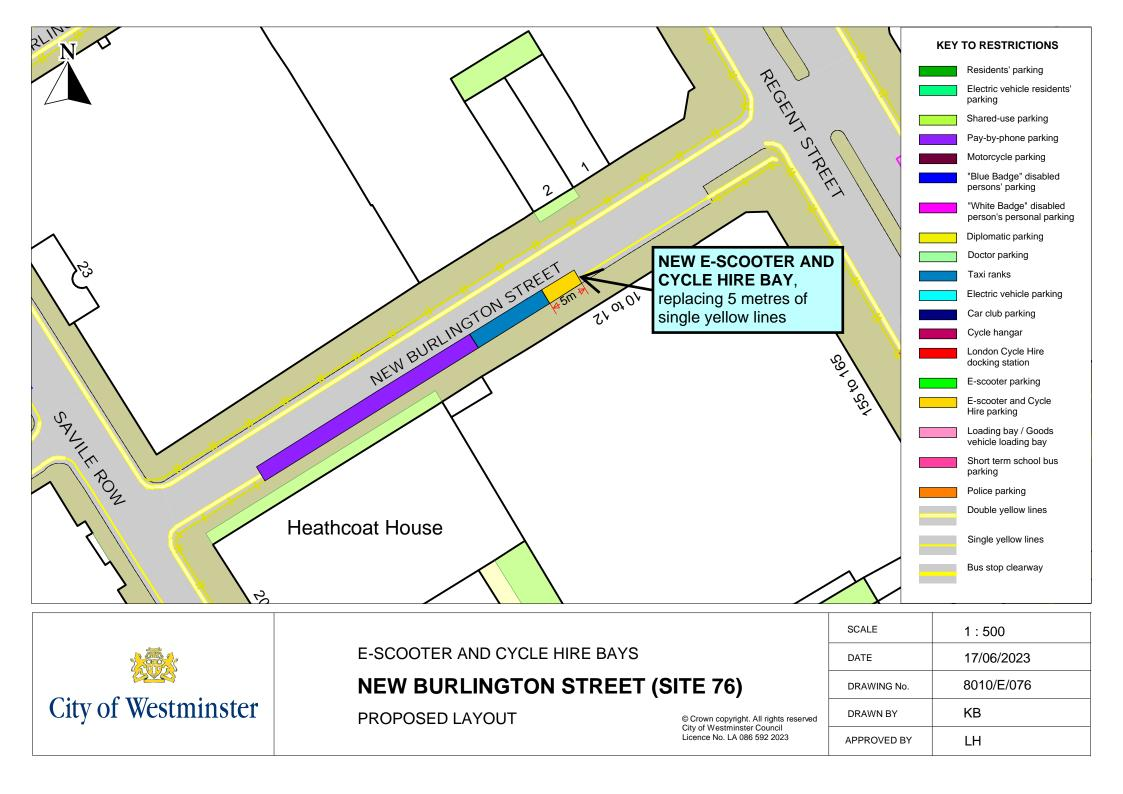
			SCALE	1 : 500
Kity of Westminster	E-SCOOTER AND CYCLE HIRE BAYS		DATE	20/06/2023
	CHARLES II STREET (SITE 43)		DRAWING No.	8010/E/043
	PROPOSED LAYOUT	© Crown copyright. All rights reserved City of Westminster Council	DRAWN BY	КВ
		Licence No. LA 086 592 2023	APPROVED BY	LH

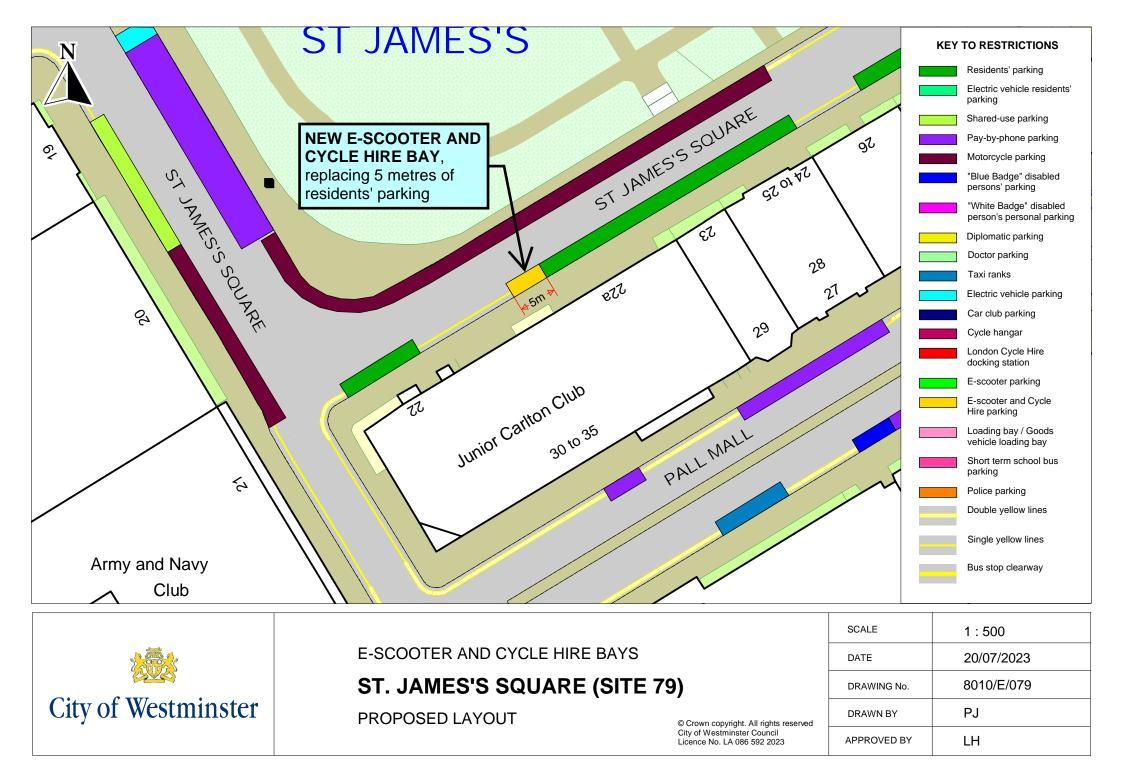


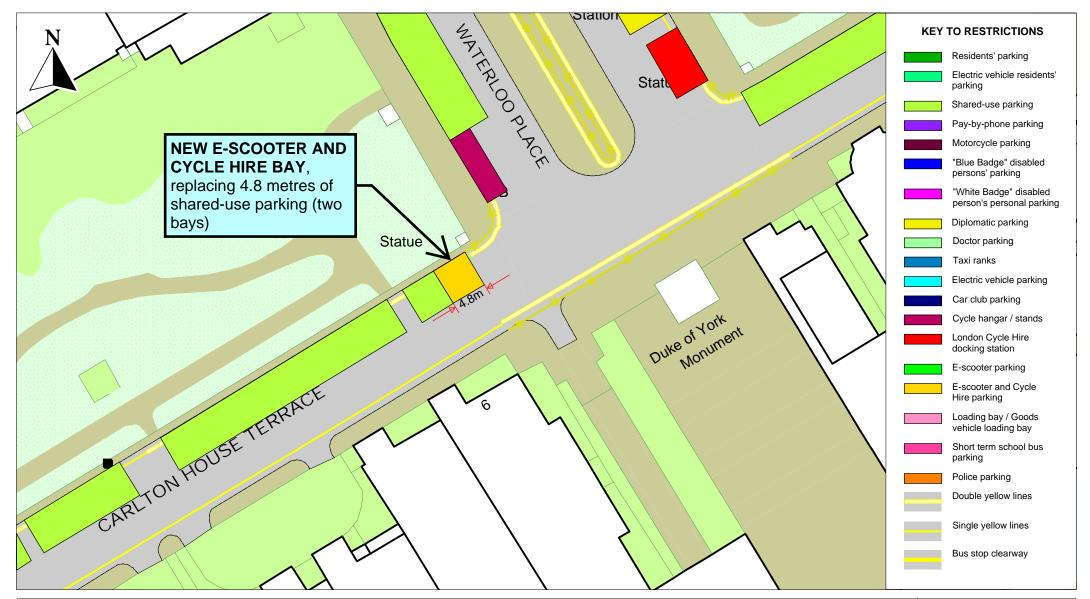


			SCALE	1 : 500
	E-SCOOTER AND CYCLE HIRE BAYS		DATE	27/06/2023
	BERKELEY SQUARE (SITE 48)		DRAWING No.	8010/E/048
City of Westminster	PROPOSED LAYOUT		DRAWN BY	LH
		© Crown copyright. All rights reserved City of Westminster Council Licence No. LA 086 592 2023	APPROVED BY	PJ

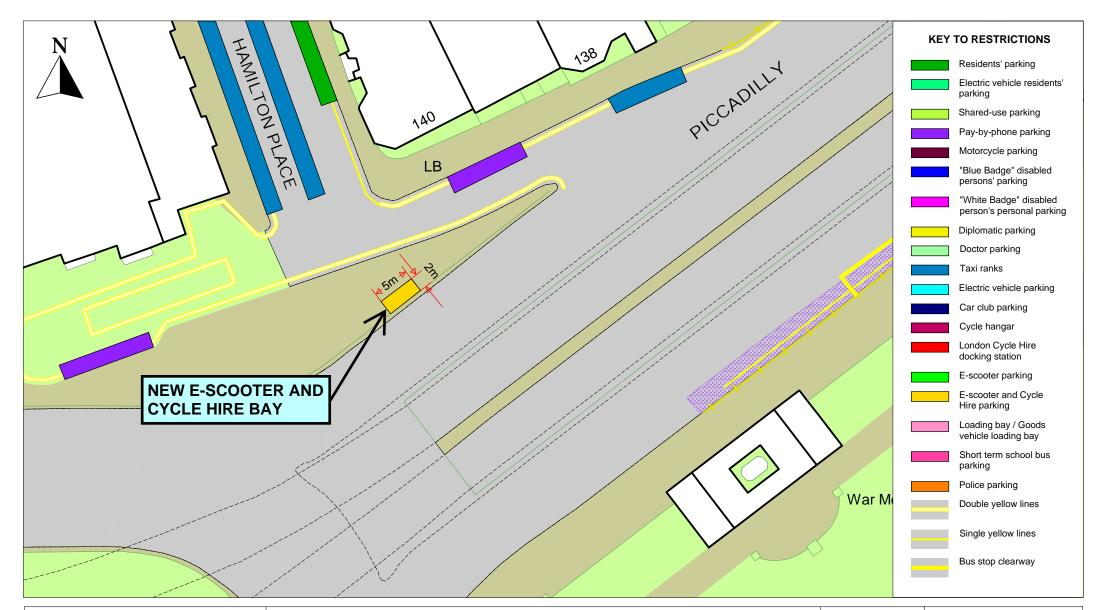




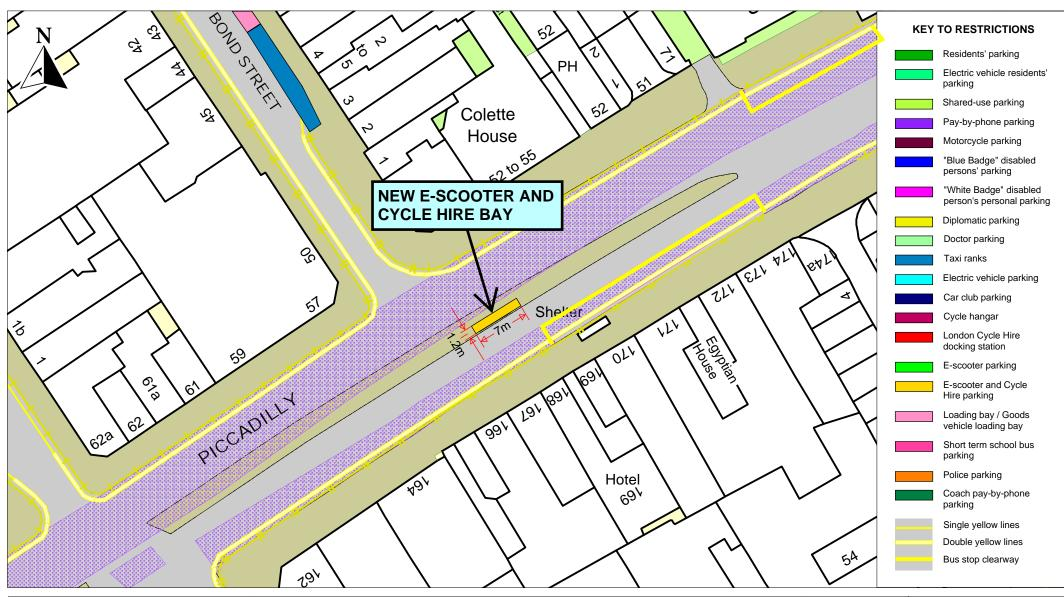




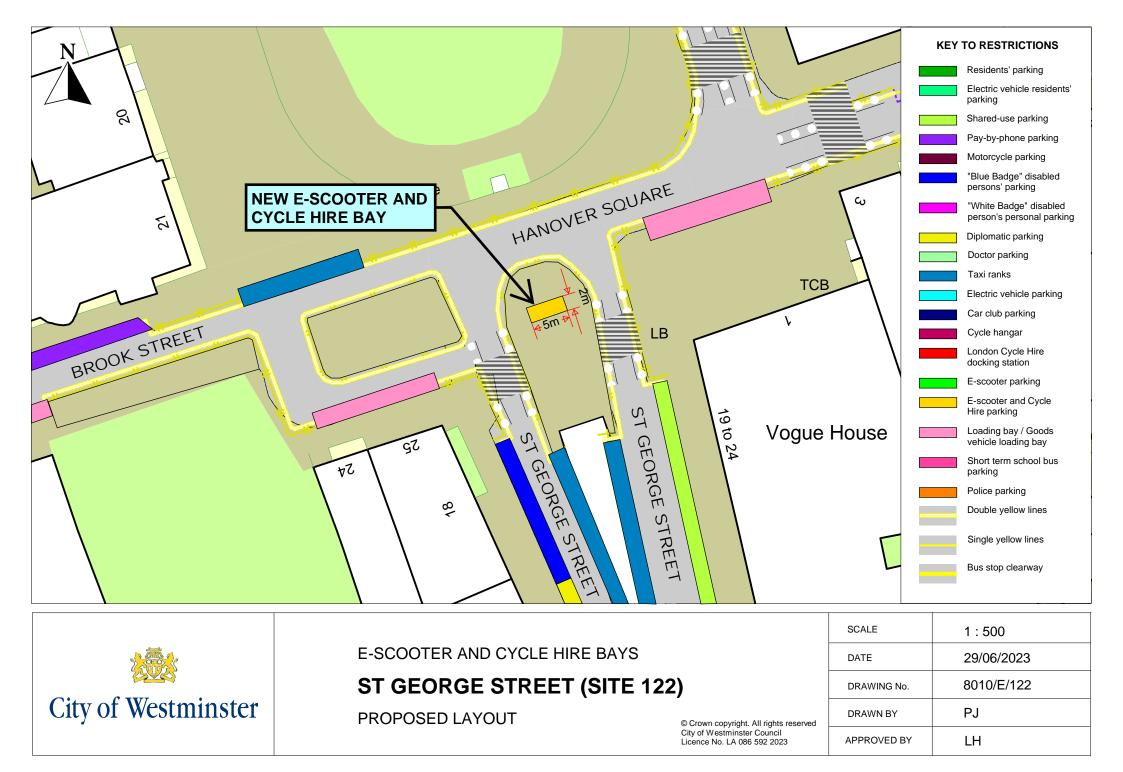
			SCALE	1 : 500
Kity of Westminster	E-SCOOTER AND CYCLE HIRE BAYS		DATE	29/06/2023
	CARLTON HOUSE TERRACE	E (SITE 80)	DRAWING No.	8010/E/080
	PROPOSED LAYOUT		DRAWN BY	LH
		© Crown copyright. All rights reserved City of Westminster Council Licence No. LA 086 592 2023	APPROVED BY	PJ

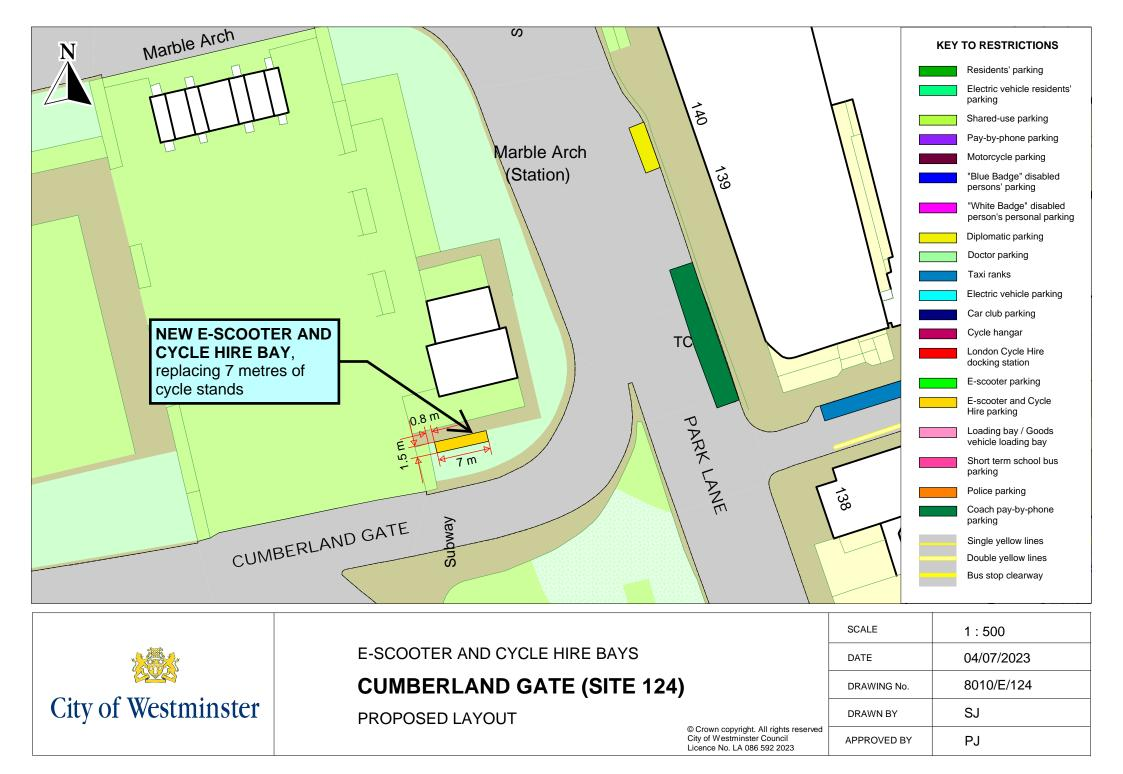


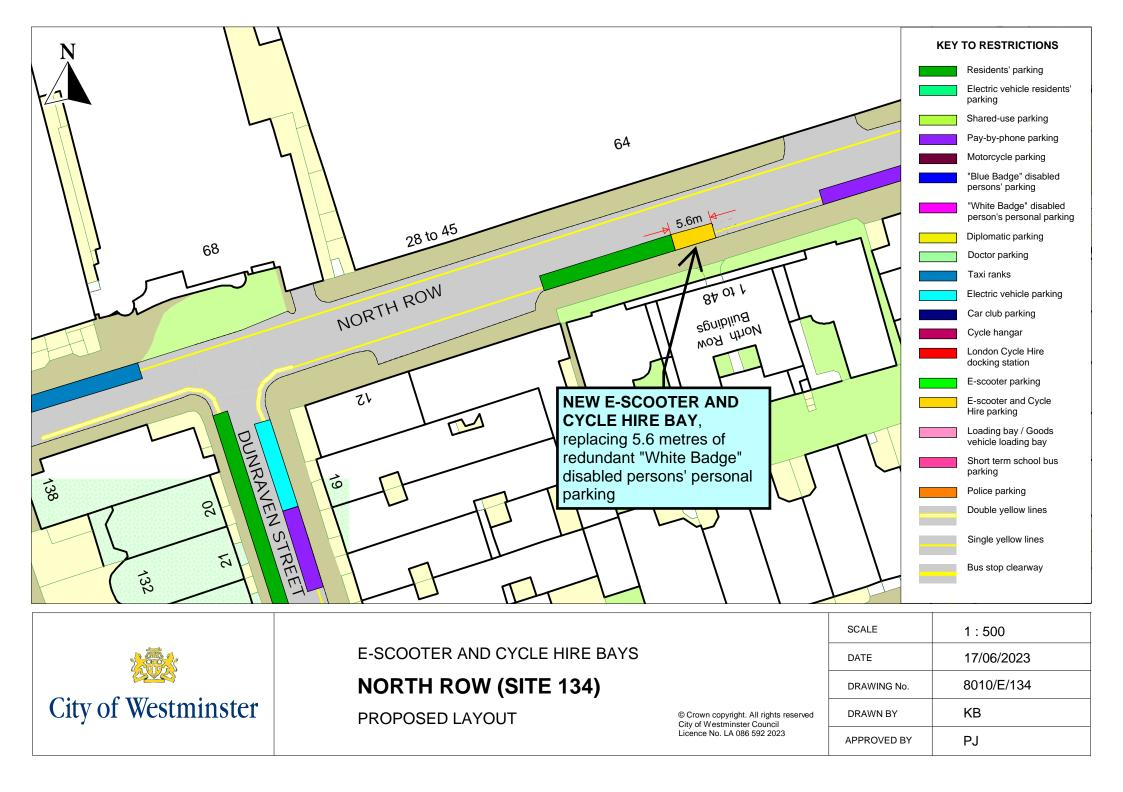
			SCALE	1 : 500	
Kity of Westminster	E-SCOOTER AND CYCLE HIRE BAYS		DATE	17/06/2023	
	HAMILTON PLACE (SITE 115)		DRAWING No.	8010/E/115	
	PROPOSED LAYOUT	© Crown copyright. All rights reserved City of Westminster Council Licence No. LA 086 592 2023	DRAWN BY	КВ	
			APPROVED BY	PJ	

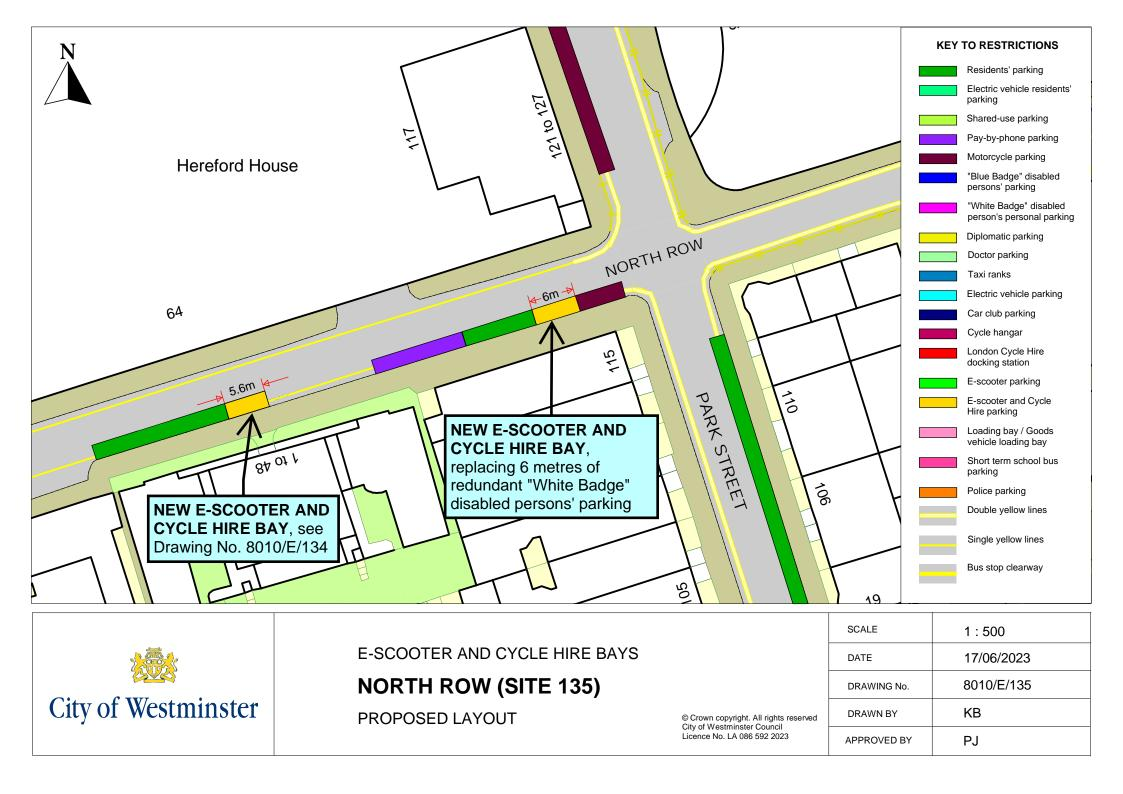


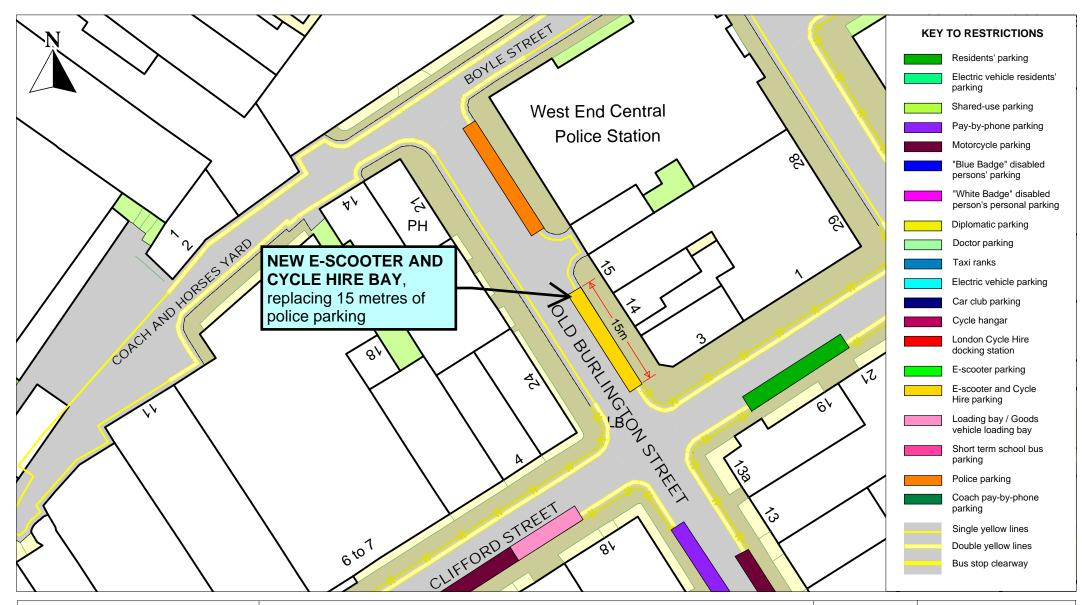
			SCALE	1 : 500
City of Westminster	E-SCOOTER AND CYCLE HIRE BAYS		DATE	20/06/2023
	PICCADILLY (SITE 121)		DRAWING No.	8010/E/121
	PROPOSED LAYOUT	© Crown copyright. All rights reserved City of Westminster Council Licence No. LA 086 592 2023	DRAWN BY	КВ
			APPROVED BY	PJ







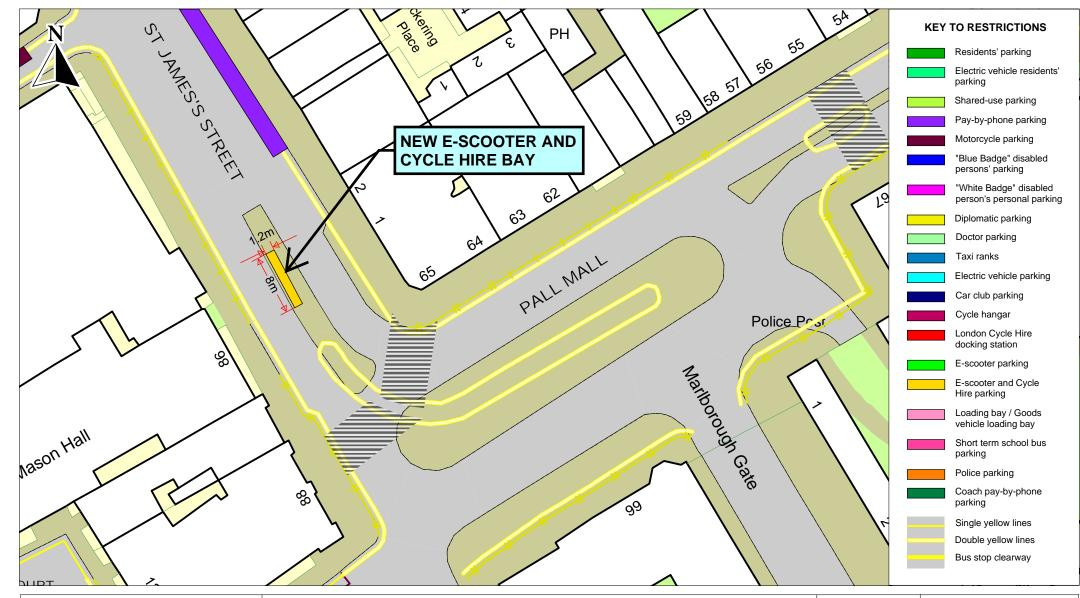




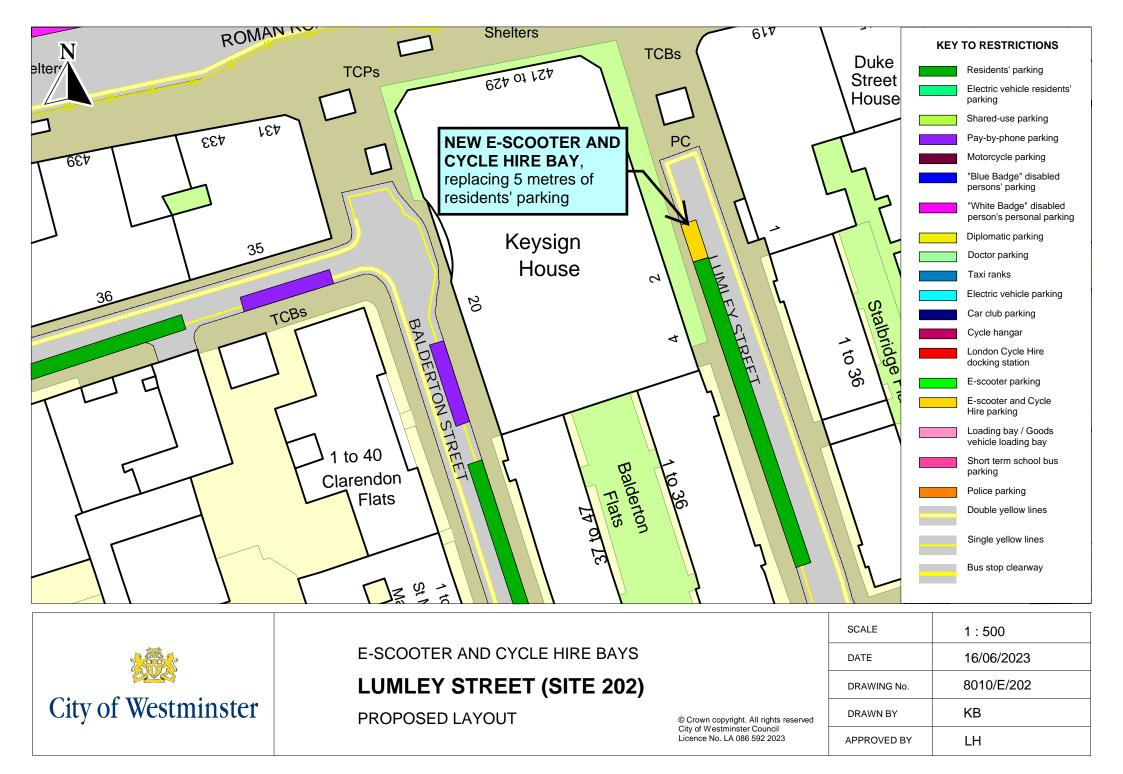


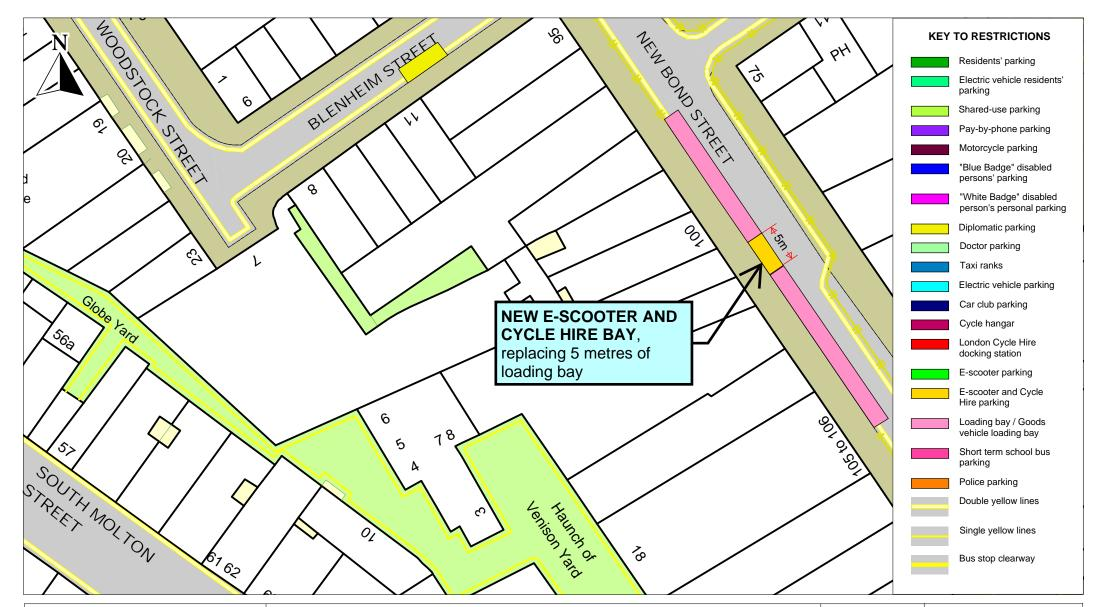


			SCALE	1 : 500
	E-SCOOTER AND CYCLE HIRE BAYS		DATE	04/07/2023
	PICCADILLY (SITE 147)		DRAWING No.	8010/E/147
City of Westminster	PROPOSED LAYOUT	© Crown copyright. All rights reserved	DRAWN BY	КВ
		City of Westminster Council Licence No. LA 086 592 2023	APPROVED BY	PJ

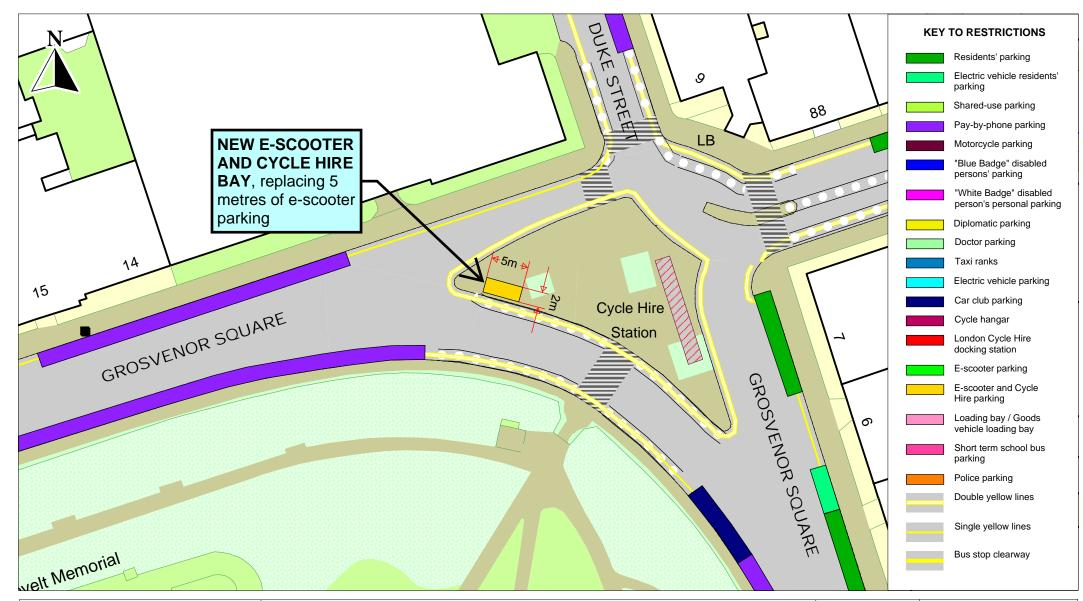


			SCALE	1 : 500
XXXX City of Westminster	E-SCOOTER AND CYCLE HIRE BAY	S	DATE	04/07/2023
	ST JAMES'S STREET (SITE	ST JAMES'S STREET (SITE 153)		8010/E/153
	PROPOSED LAYOUT	© Crown copyright. All rights reserved	DRAWN BY	КВ
		City of Westminster Council Licence No. LA 086 592 2023	APPROVED BY	PJ

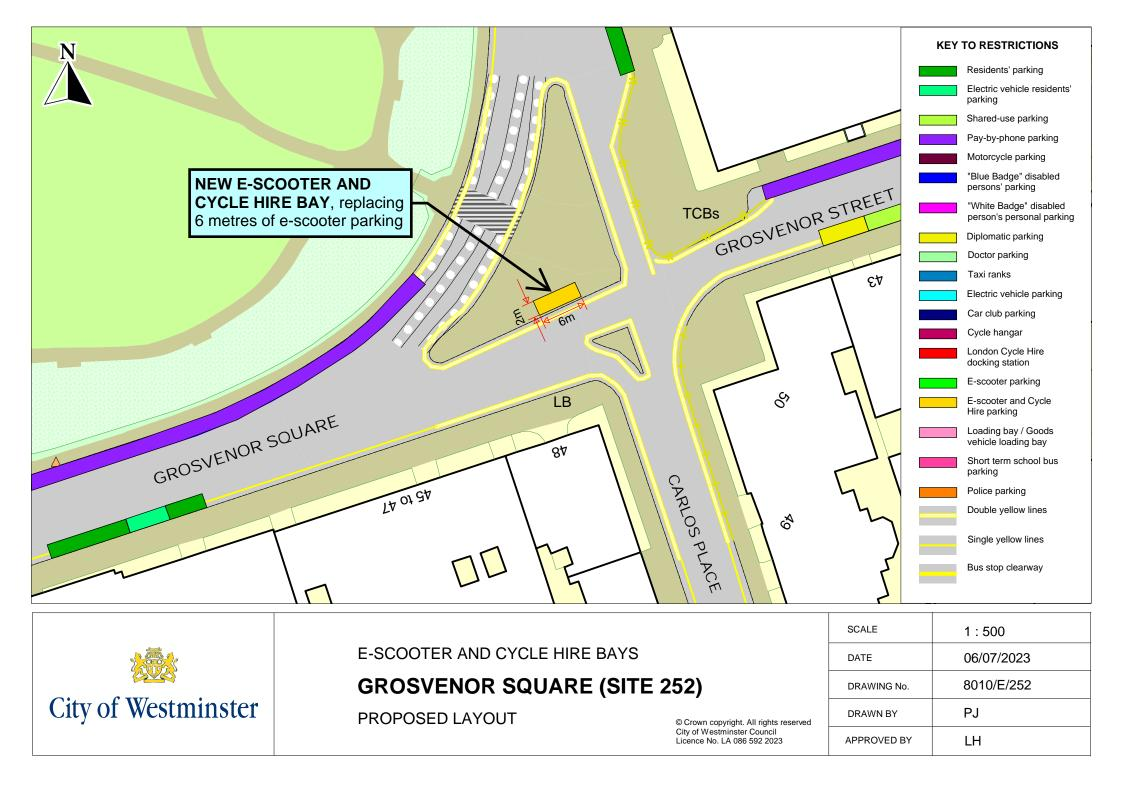


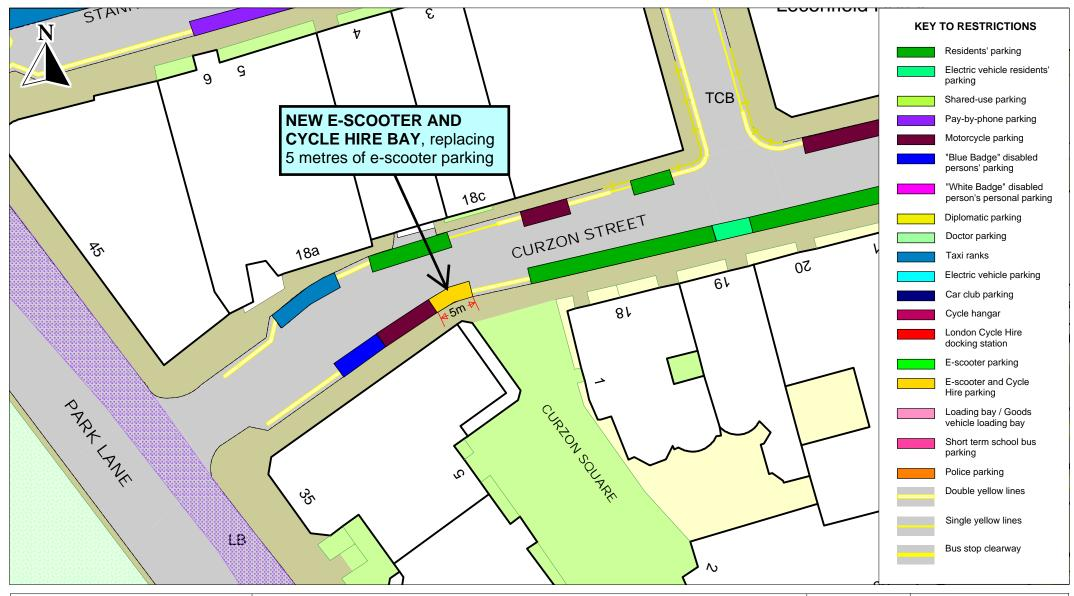


			SCALE	1 : 500
Kity of Westminster	E-SCOOTER AND CYCLE HIRE BAYS		DATE	15/06/2023
	NEW BOND STREET (SITE 206)		DRAWING No.	8010/E/206
	PROPOSED LAYOUT	© Crown copyright. All rights reserved	DRAWN BY	КВ
	City Lice		APPROVED BY	LH

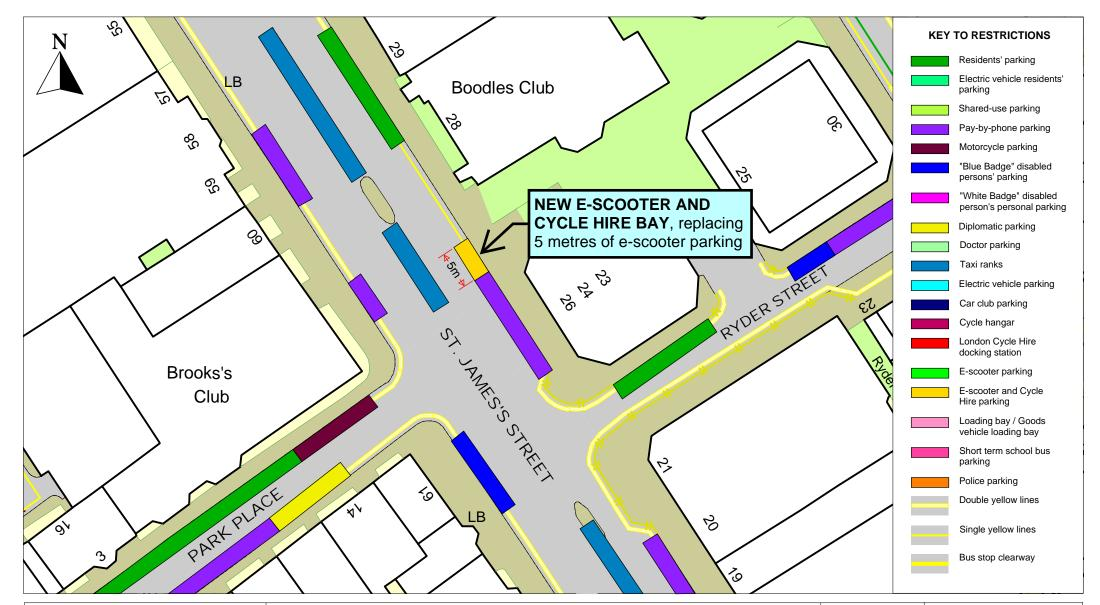




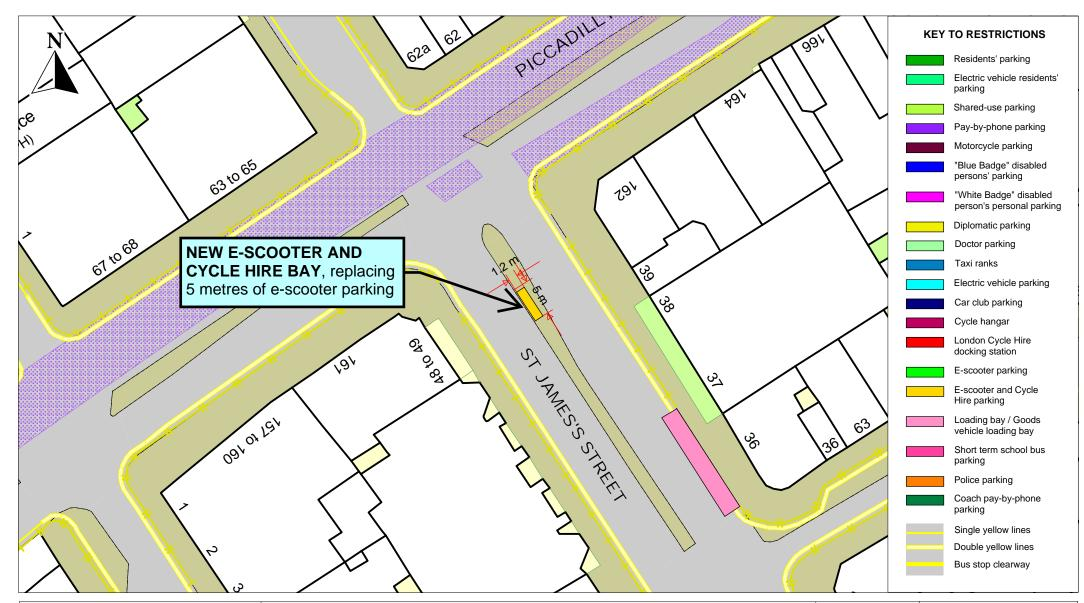




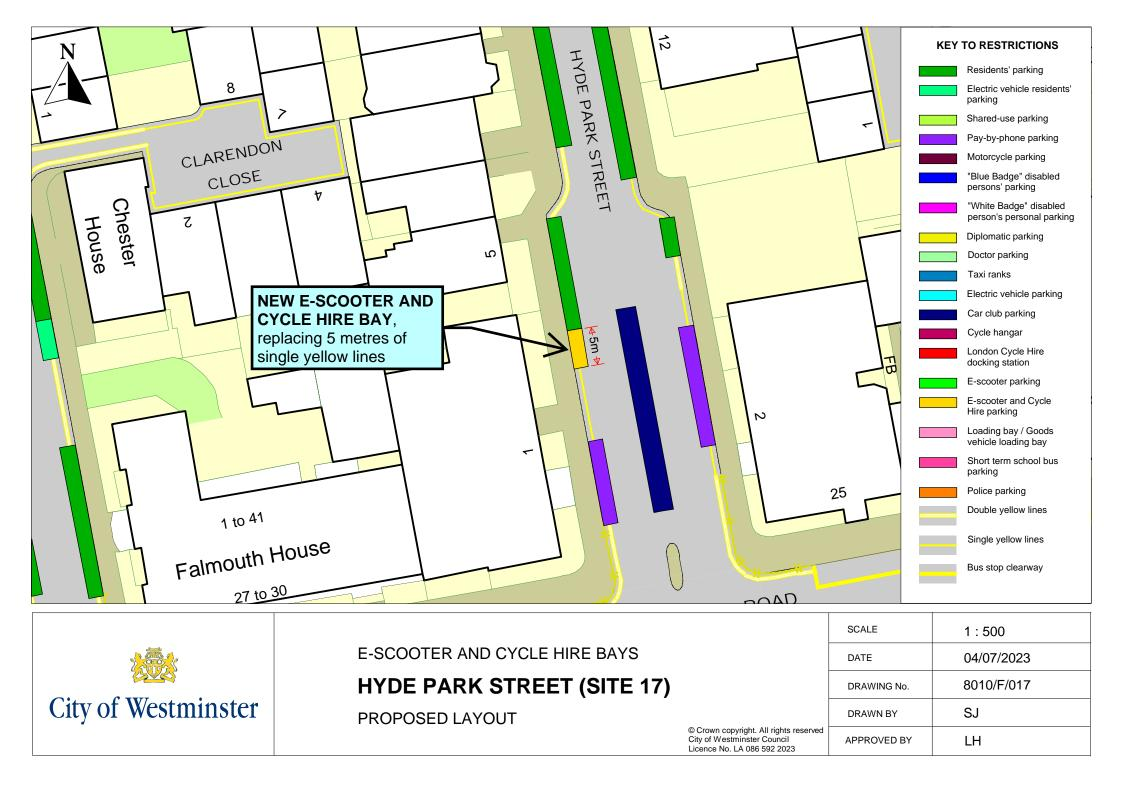
			SCALE	1 : 500
City of Westminster	E-SCOOTER AND CYCLE HIRE BAYS		DATE	26/06/2023
	CURZON STREET (SITE 253)		DRAWING No.	8010/E/253
	PROPOSED LAYOUT		DRAWN BY	LH
		© Crown copyright. All rights reserved City of Westminster Council Licence No. LA 086 592 2023	APPROVED BY	PJ

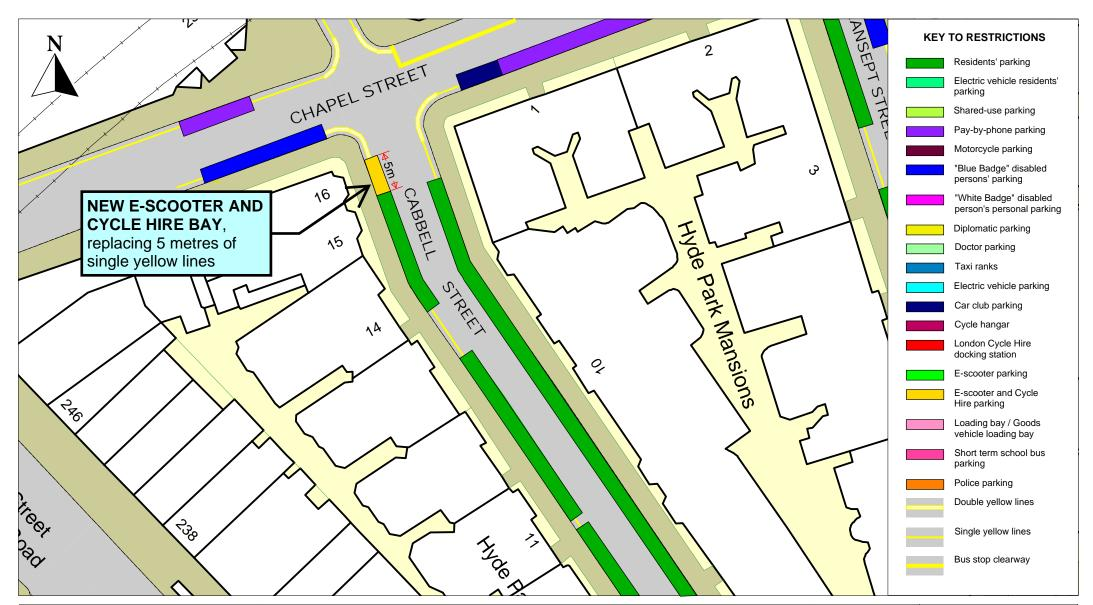


			SCALE	1 : 500
City of Westminster	E-SCOOTER AND CYCLE HIRE BAYS		DATE	29/06/2023
	ST JAMES'S STREET (SITE 2	254)	DRAWING No.	8010/E/254
	PROPOSED LAYOUT		DRAWN BY	LH
		© Crown copyright. All rights reserved City of Westminster Council Licence No. LA 086 592 2023	APPROVED BY	PJ



			SCALE	1 : 500
	E-SCOOTER AND CYCLE HIRE BA	YS	DATE	20/07/2023
	ST JAMES'S STREET (SIT	ſE 255)	DRAWING No. 8010/E/2	
City of Westminster	PROPOSED LAYOUT	© Crown copyright. All rights reserved	DRAWN BY	PJ
		City of Westminster Council Licence No. LA 086 592 2023	APPROVED BY	LH

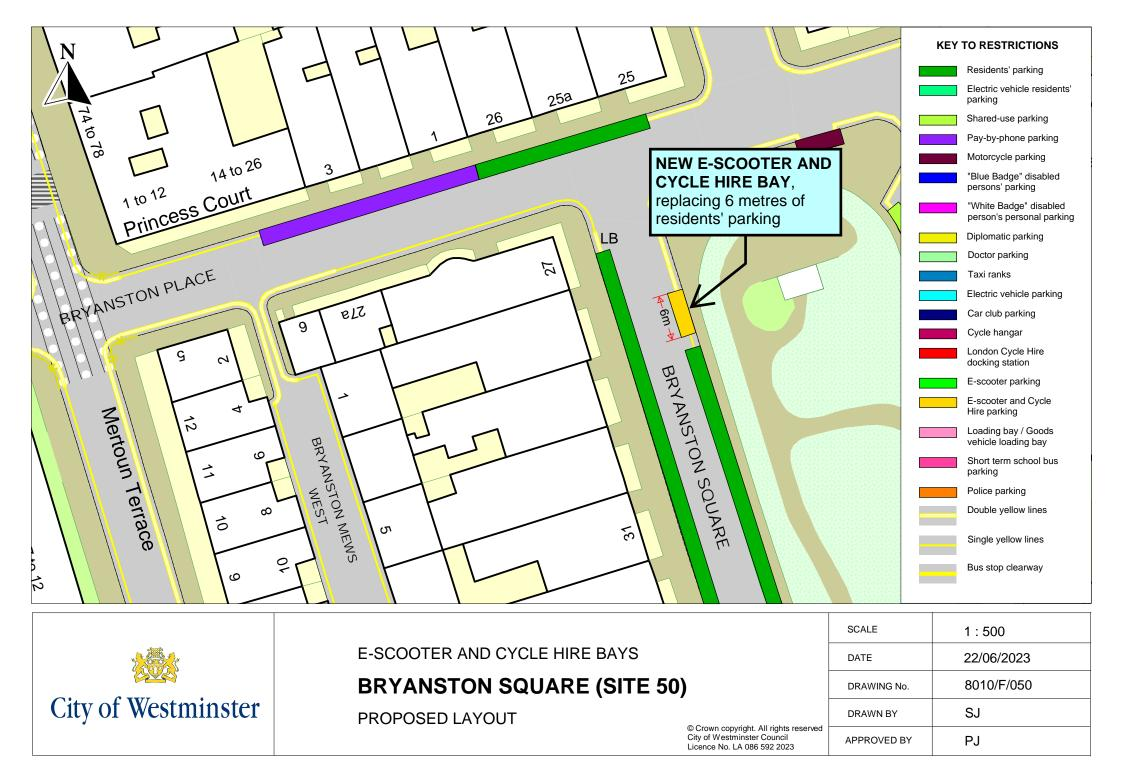


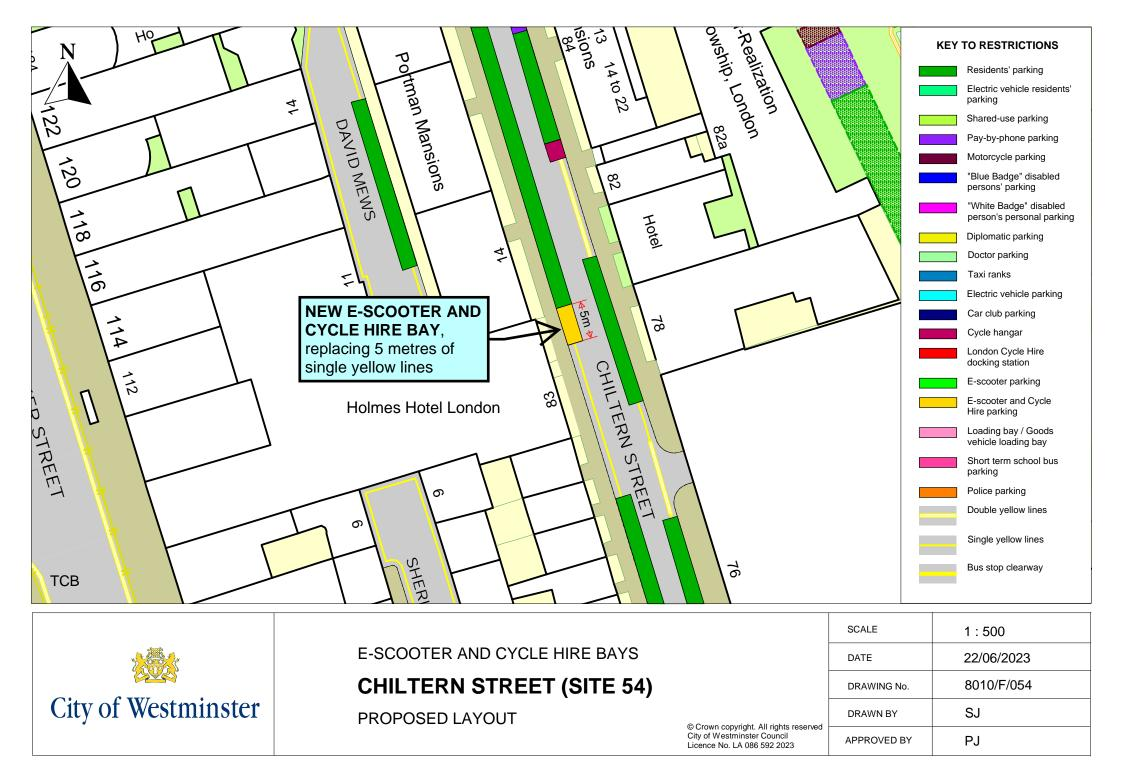


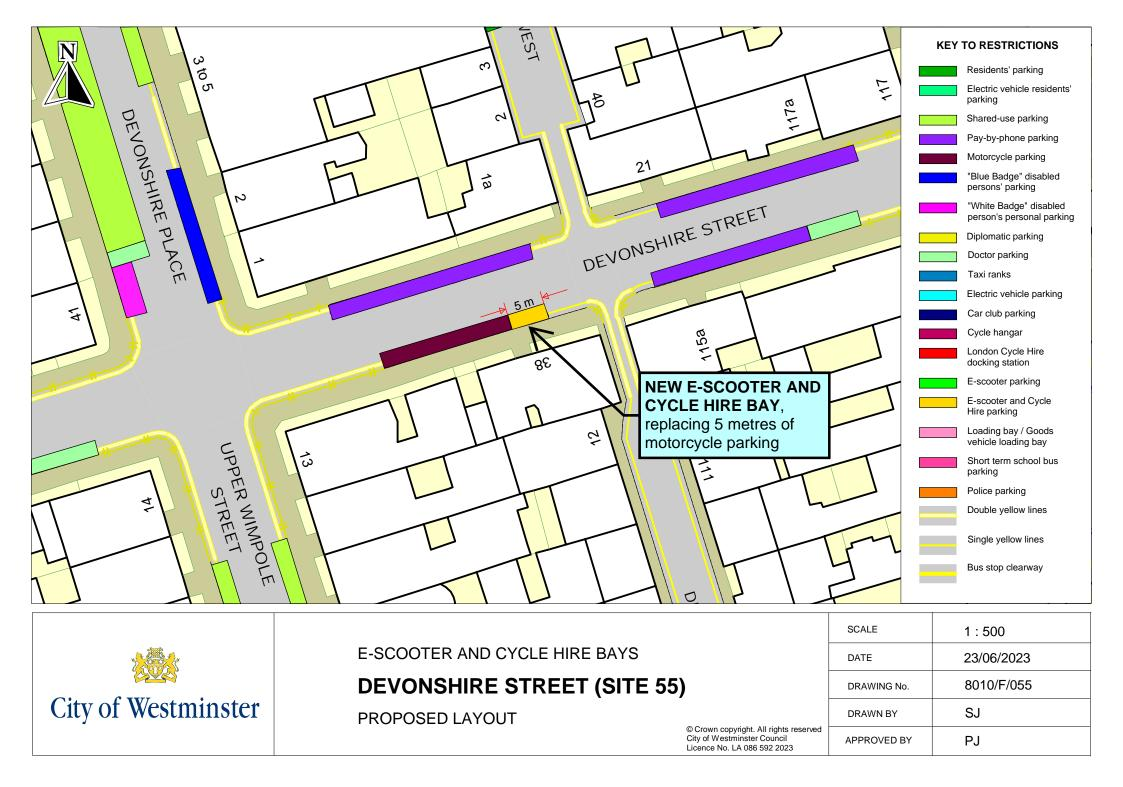
			SCALE	1 : 500
	E-SCOOTER AND CYCLE HIRE BAYS		DATE	04/07/2023
	CABBELL STREET (SITE 42)		DRAWING No.	8010/F/042
City of Westminster	PROPOSED LAYOUT		DRAWN BY	SJ
		© Crown copyright. All rights reserved City of Westminster Council Licence No. LA 086 592 2023	APPROVED BY	LH

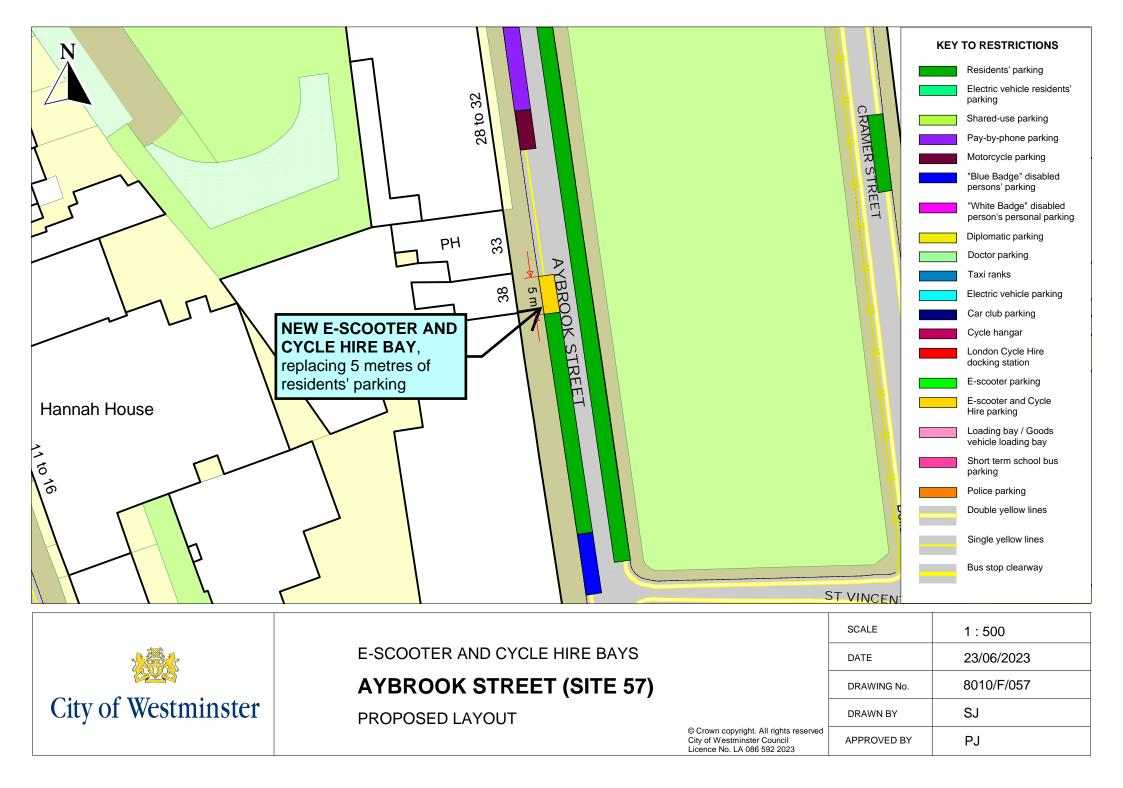


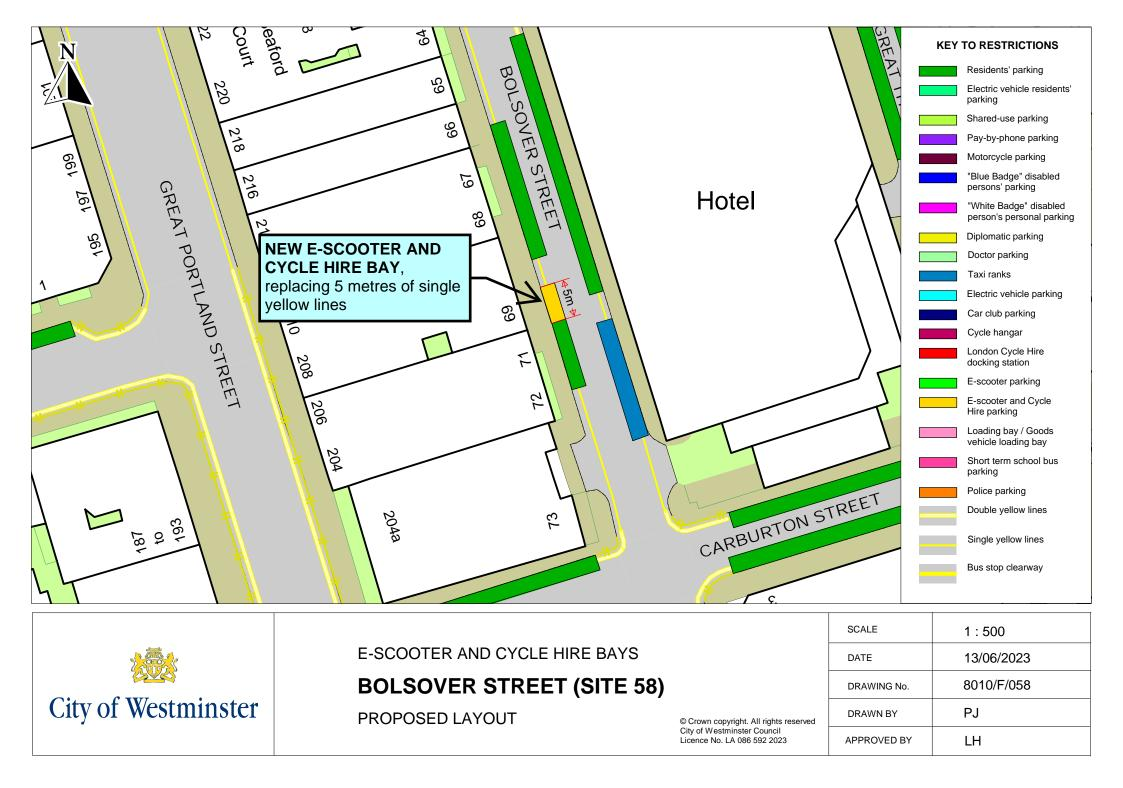
			SCALE	1 : 500
City of Westminster	E-SCOOTER AND CYCLE HIRE BAYS		DATE	04/07/2023
	KENDAL STREET (SITE 44)		DRAWING No.	8010/F/044
	PROPOSED LAYOUT		DRAWN BY	SJ
		© Crown copyright. All rights reserved City of Westminster Council Licence No. LA 086 592 2023	APPROVED BY	LH

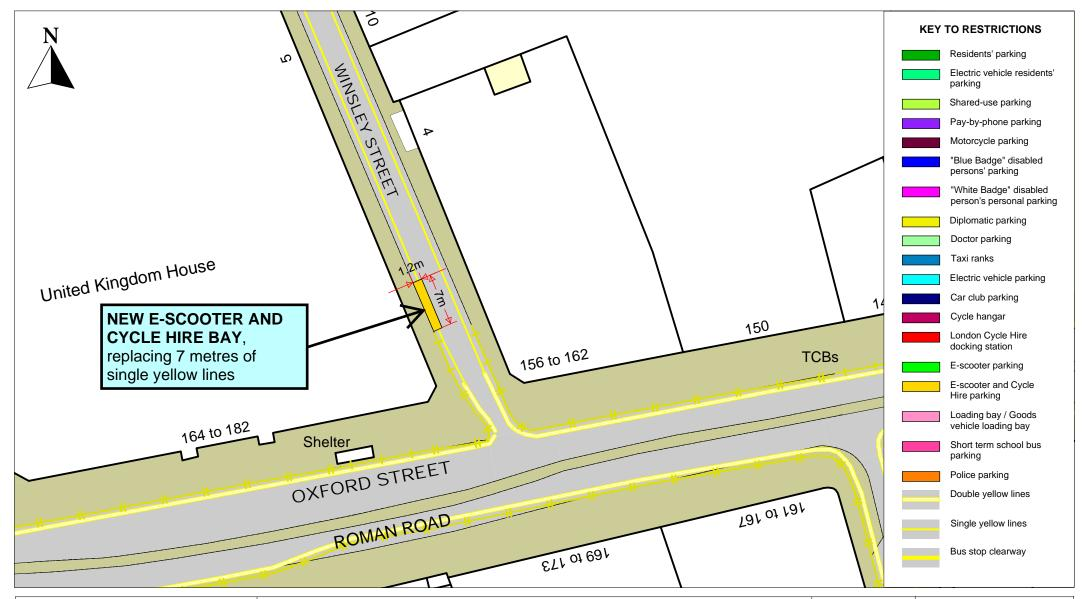




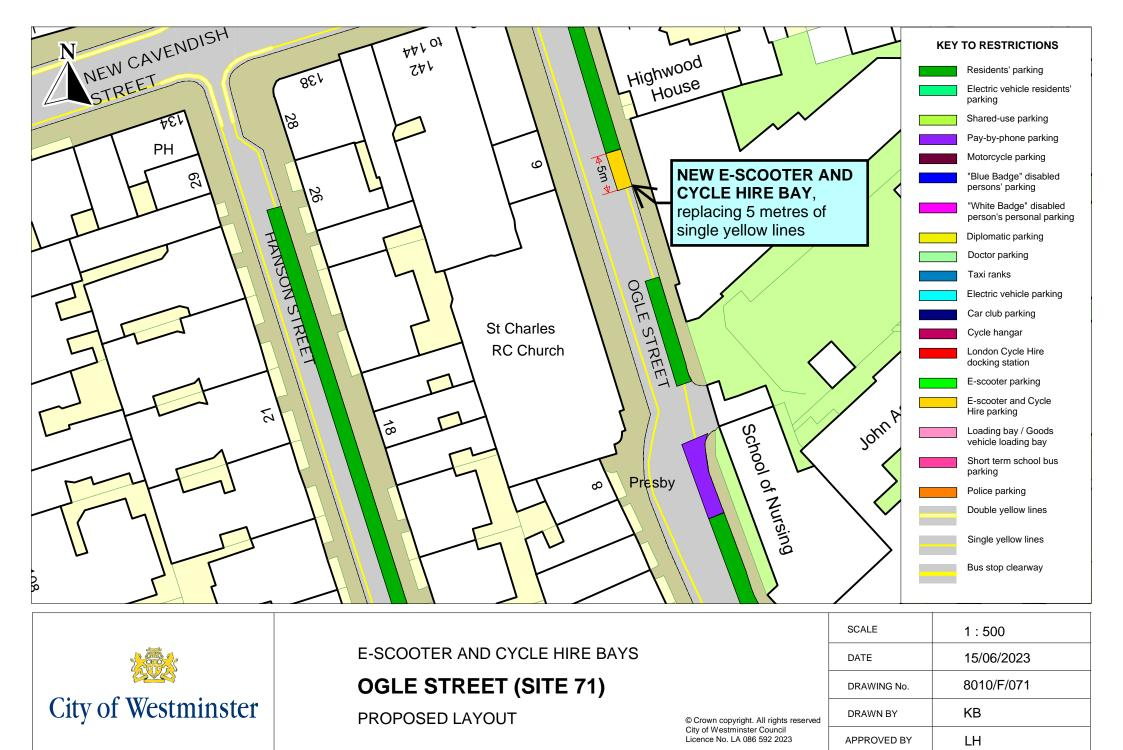


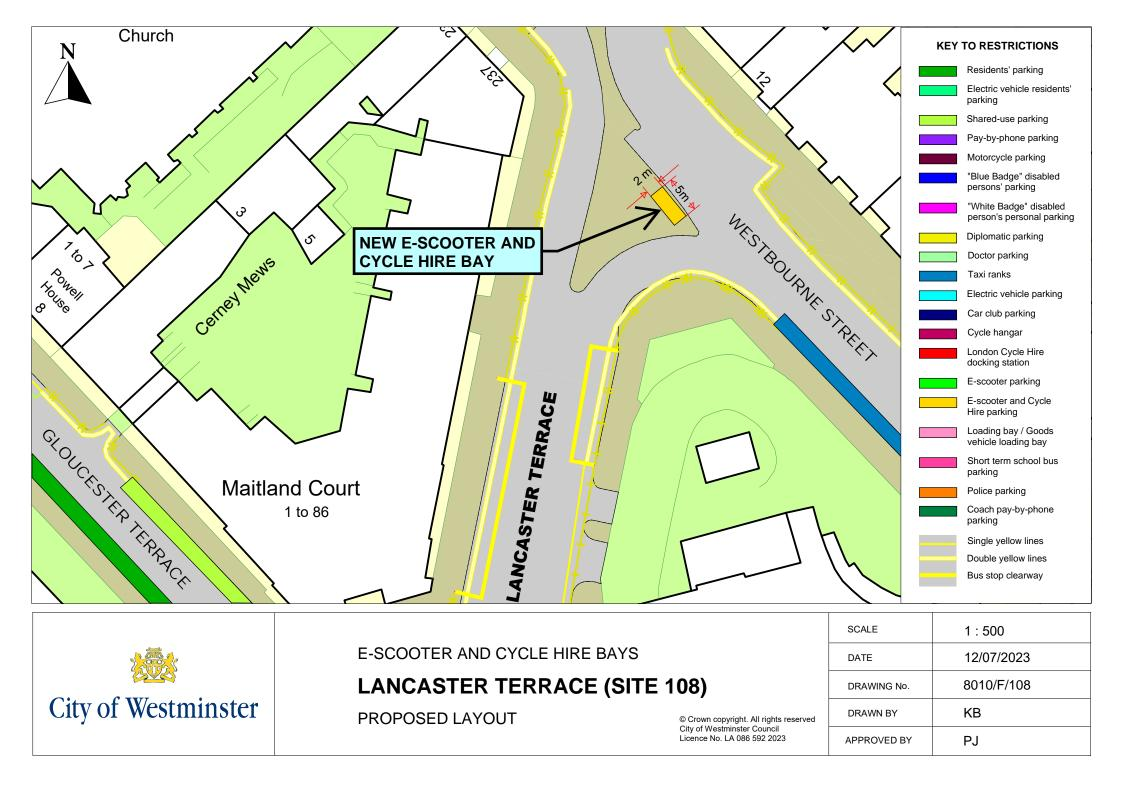


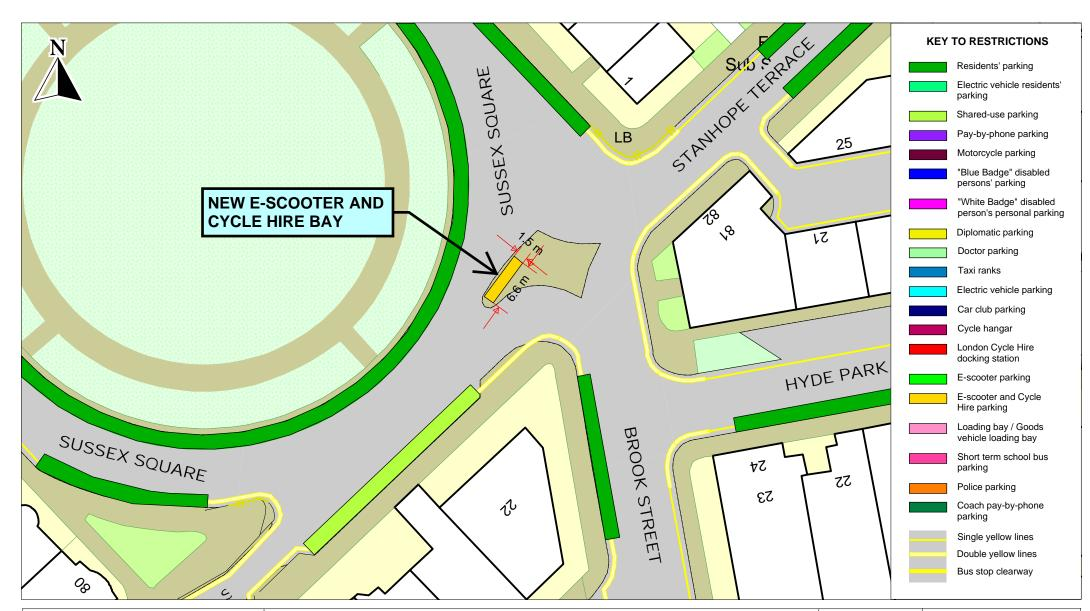




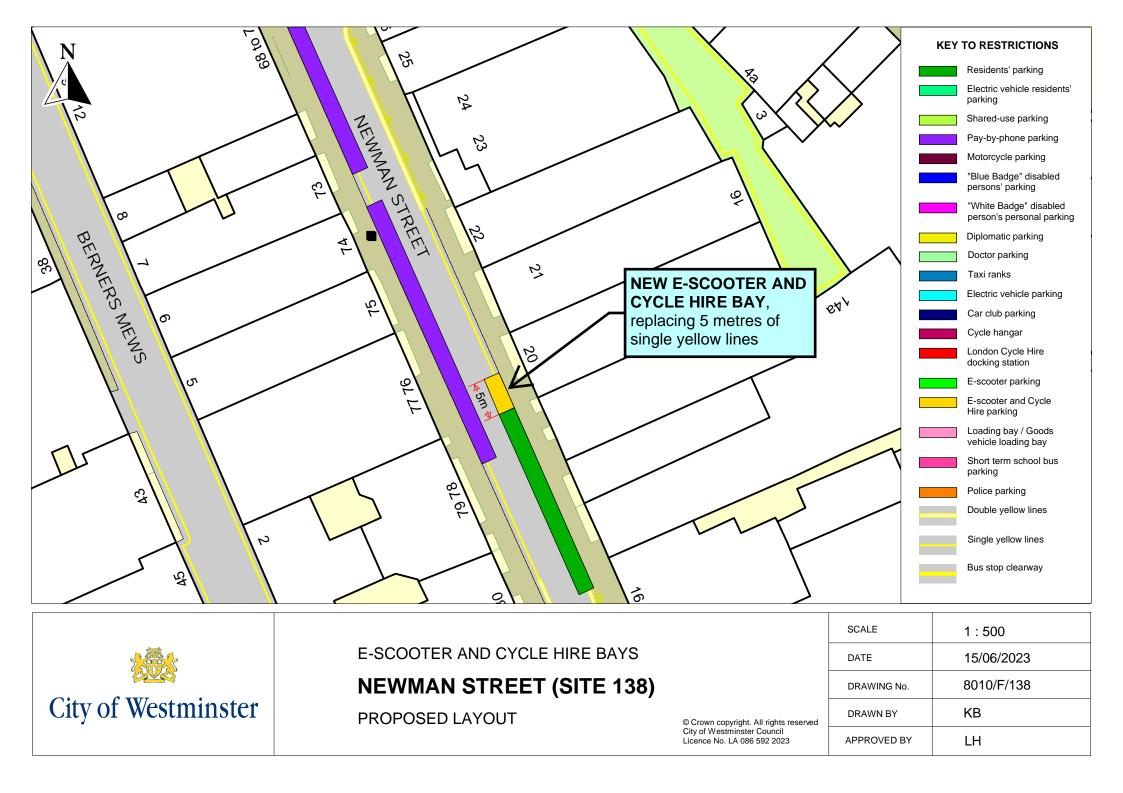
			SCALE	1 : 500
City of Westminster	E-SCOOTER AND CYCLE HIRE BAYS		DATE	16/06/2023
	WINSLEY STREET (SITE 62)		DRAWING No.	8010/F/062
	PROPOSED LAYOUT	© Crown copyright. All rights reserved	DRAWN BY	КВ
		City of Westminster Council Licence No. LA 086 592 2023	APPROVED BY	LH

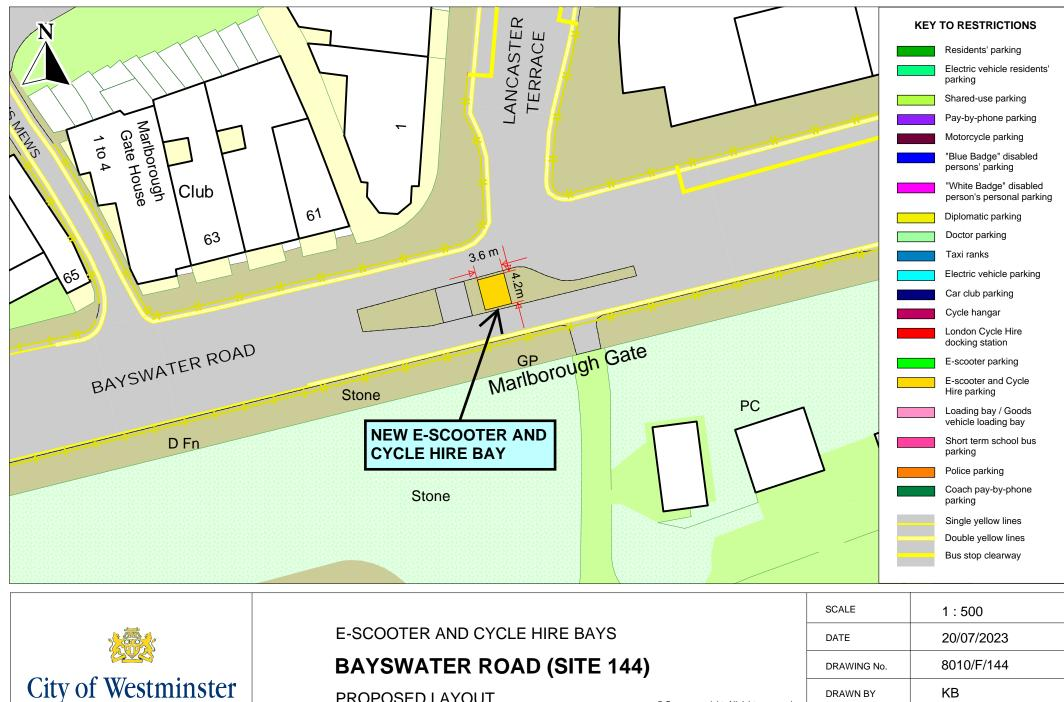






			SCALE	1 : 500
Kity of Westminster	E-SCOOTER AND CYCLE HIRE BAYS		DATE	17/07/2023
	SUSSEX SQUARE (SITE 109)		DRAWING No.	8010/F/109
	PROPOSED LAYOUT	© Crown copyright. All rights reserved	DRAWN BY	PJ
		City of Westminster Council Licence No. LA 086 592 2023	APPROVED BY	LH



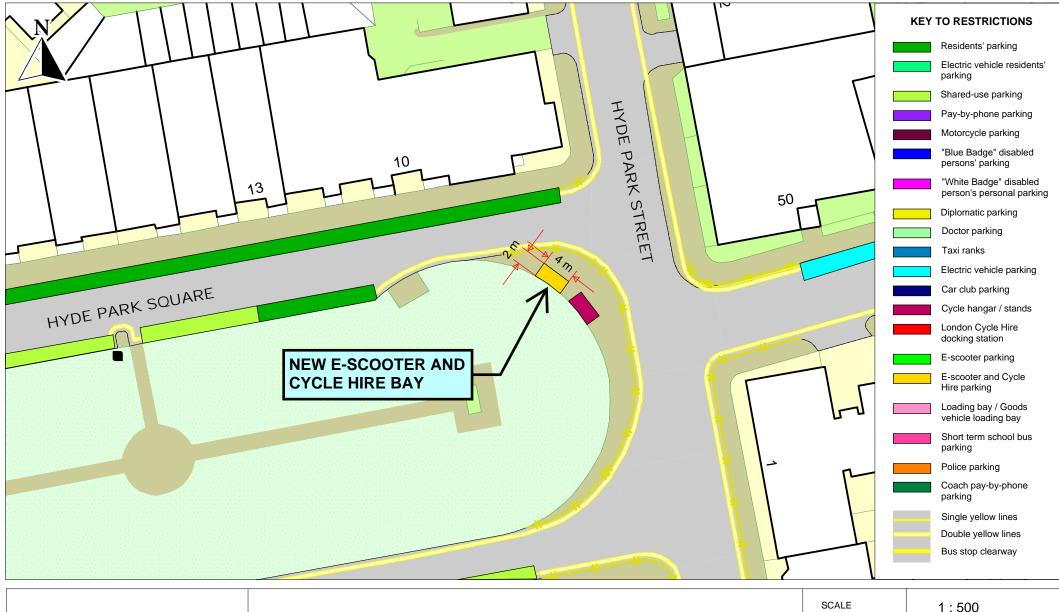


PROPOSED LAYOUT

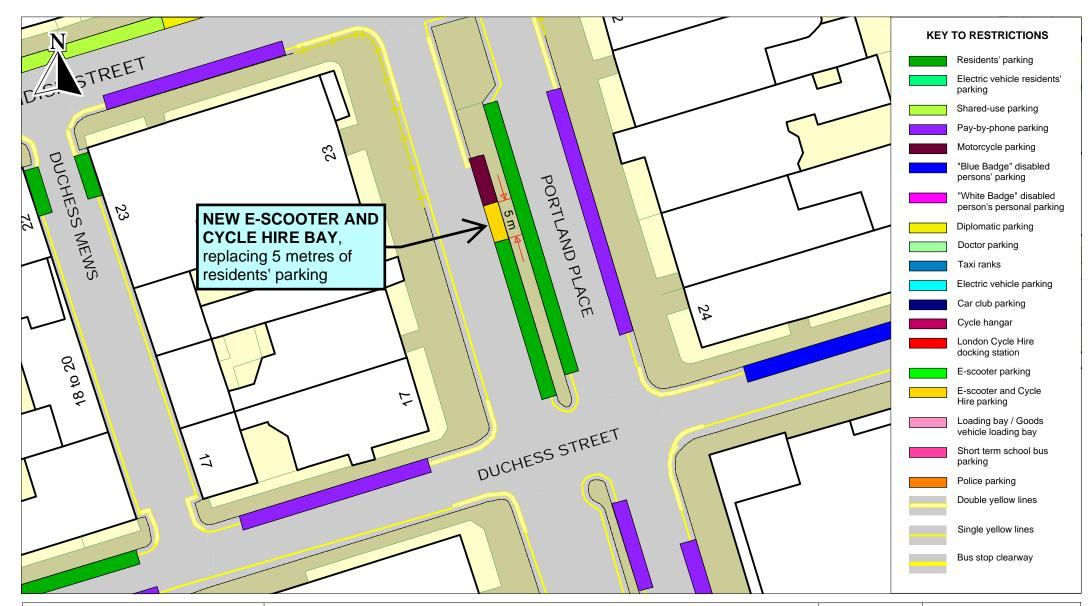
© Crown copyright. All rights reserved City of Westminster Council Licence No. LA 086 592 2023

APPROVED BY

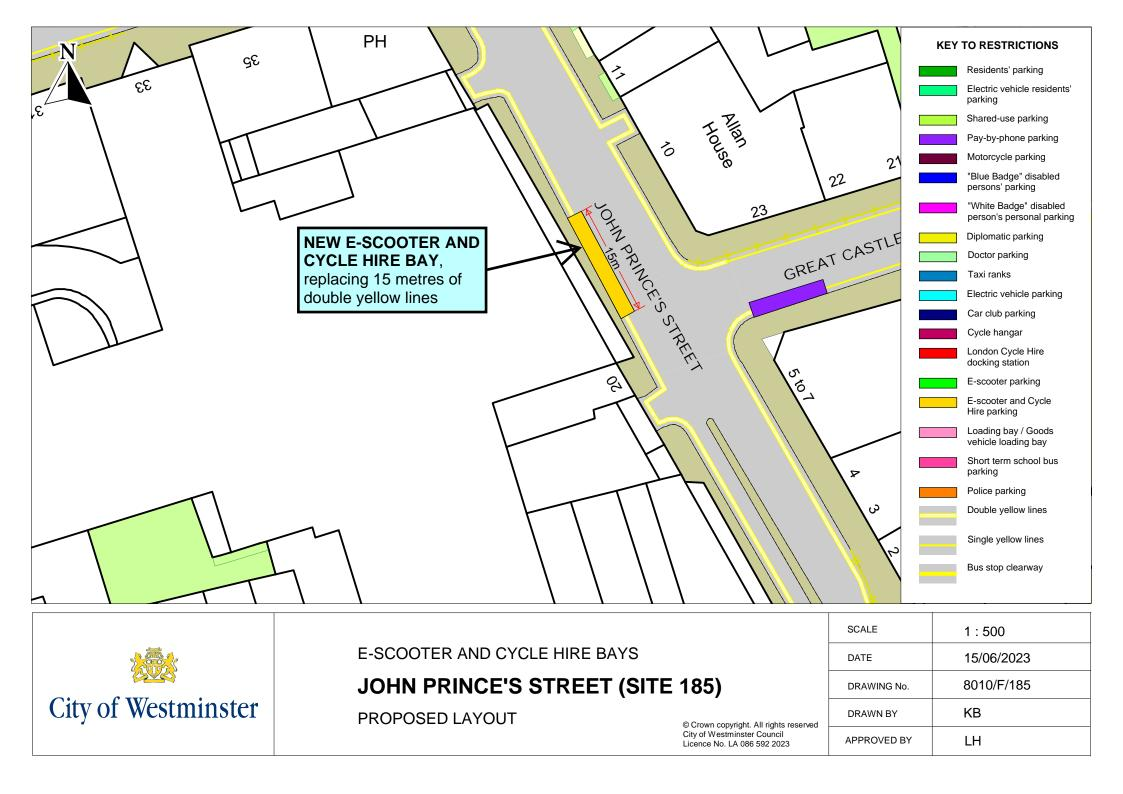
PJ

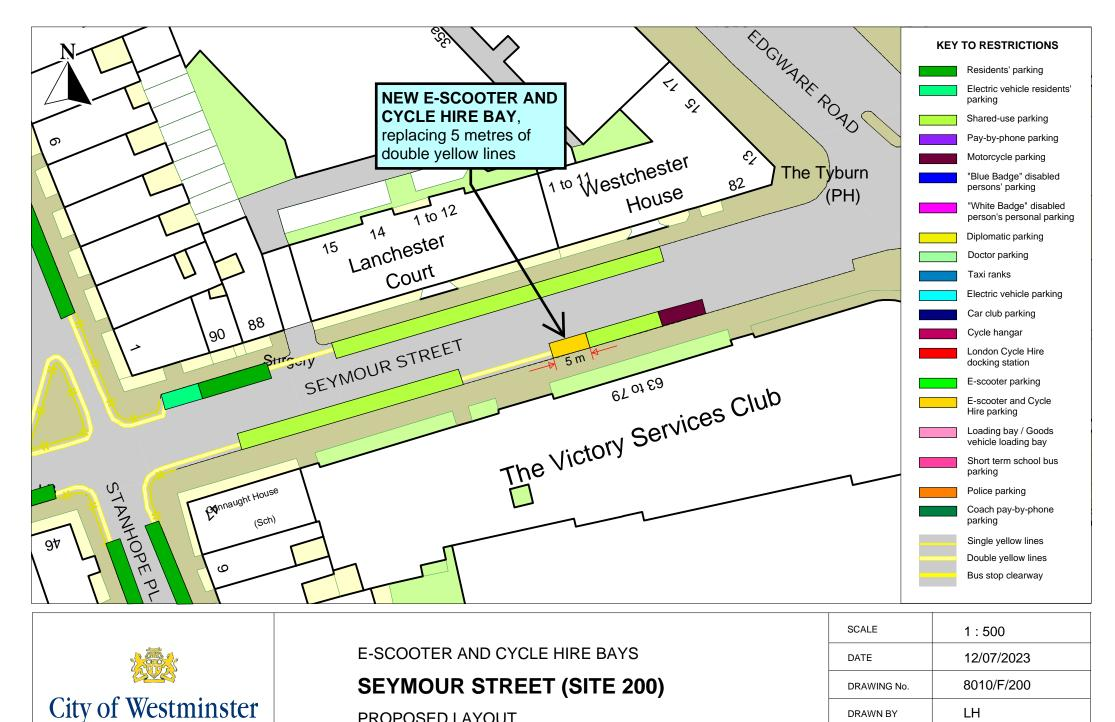






			SCALE	1 : 500
Kity of Westminster	E-SCOOTER AND CYCLE HIRE BAYS		DATE	23/06/2023
	PORTLAND PLACE (SITE 158)		DRAWING No.	8010/F/158
	PROPOSED LAYOUT		DRAWN BY	SJ
		© Crown copyright. All rights reserved City of Westminster Council Licence No. LA 086 592 2023	APPROVED BY	PJ





LH

PJ

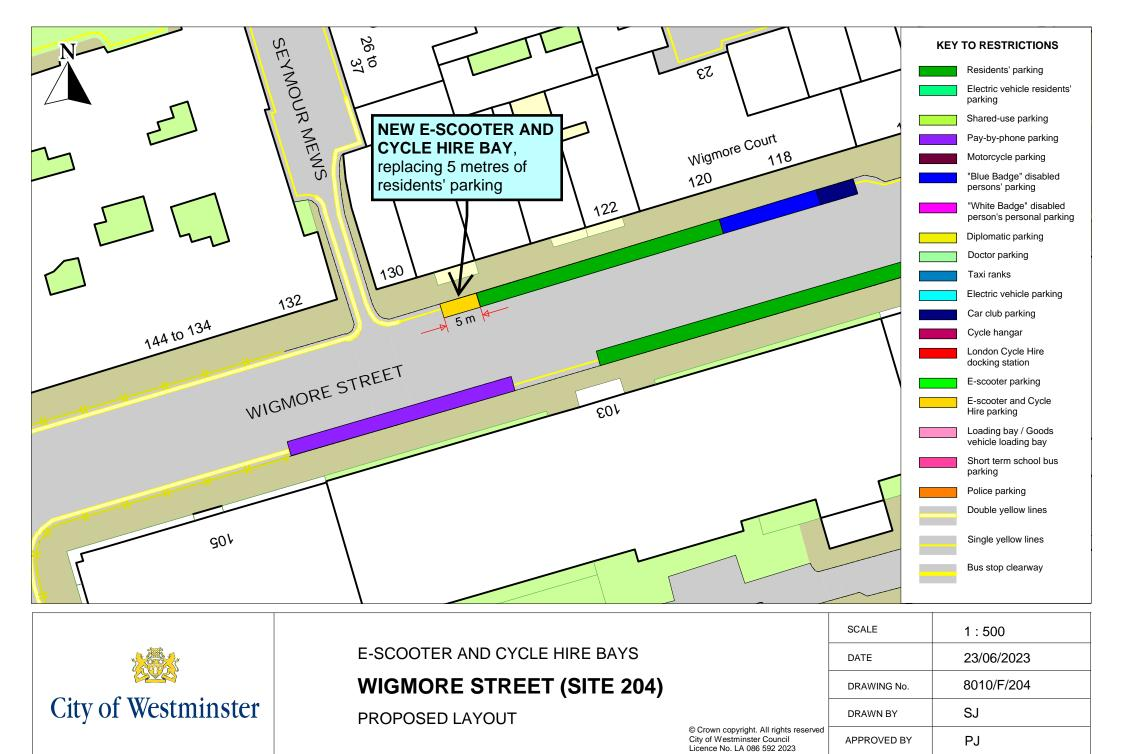
DRAWN BY

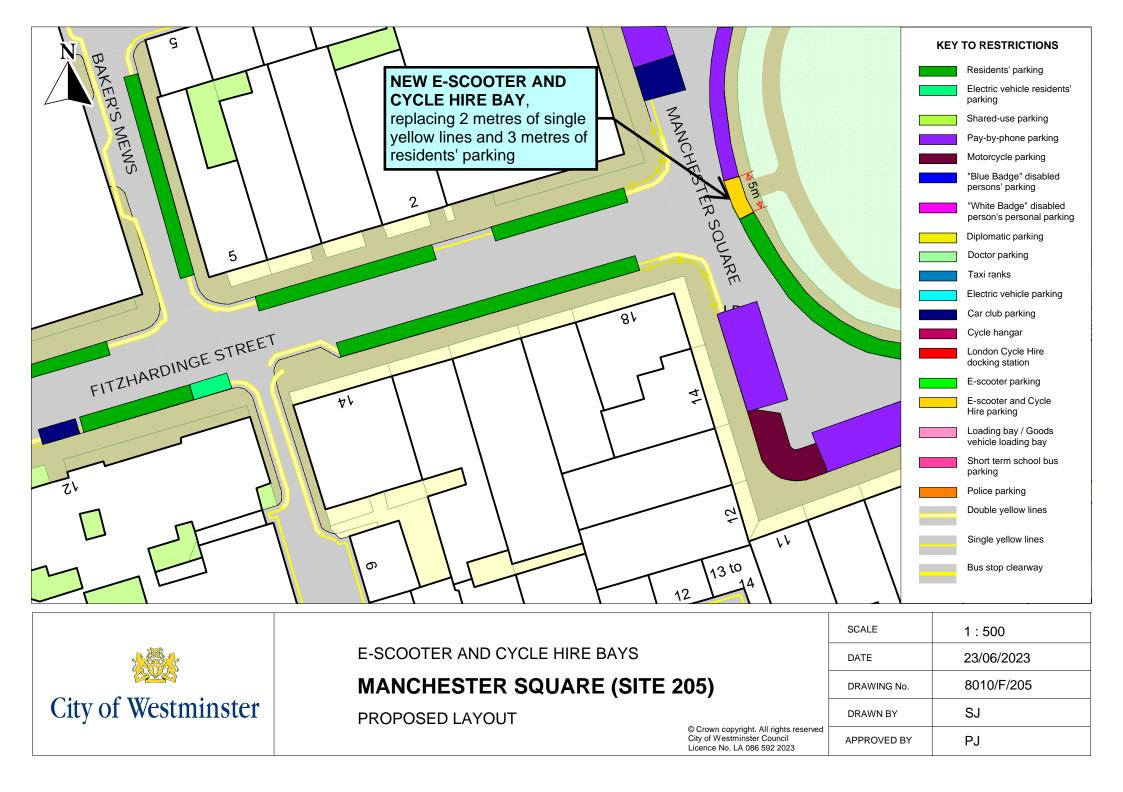
APPROVED BY

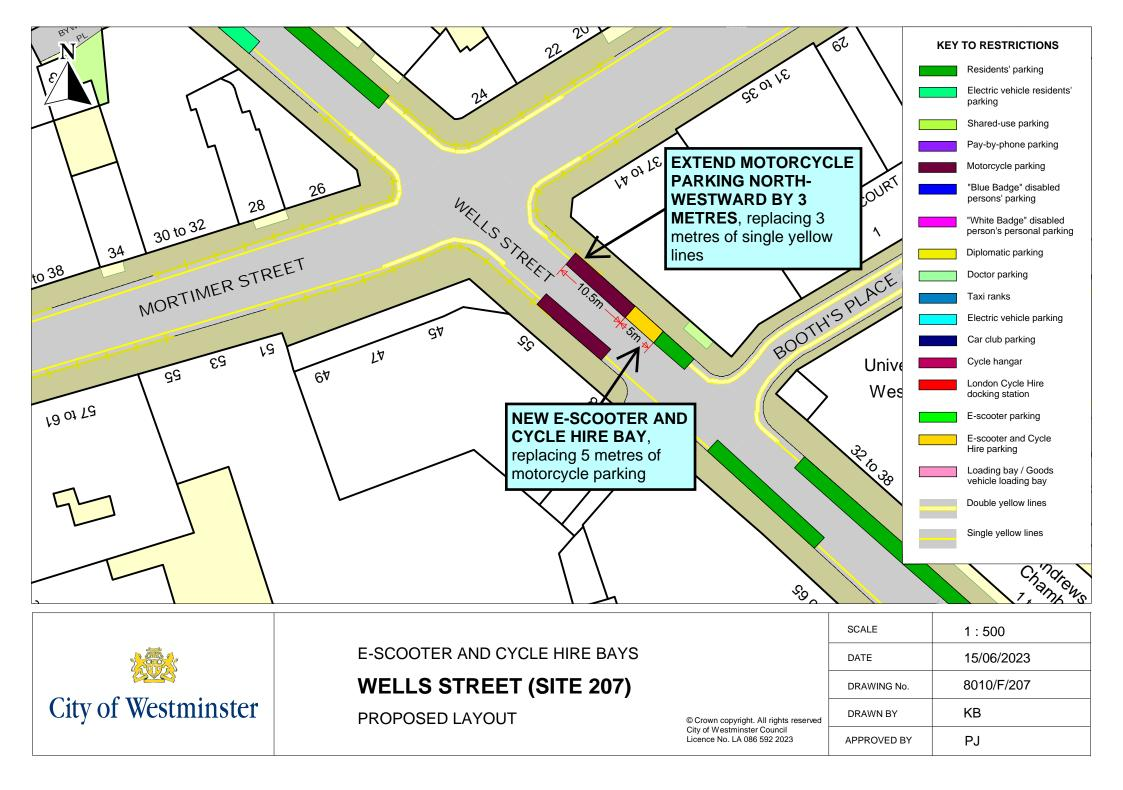
© Crown copyright. All rights reserved City of Westminster Council

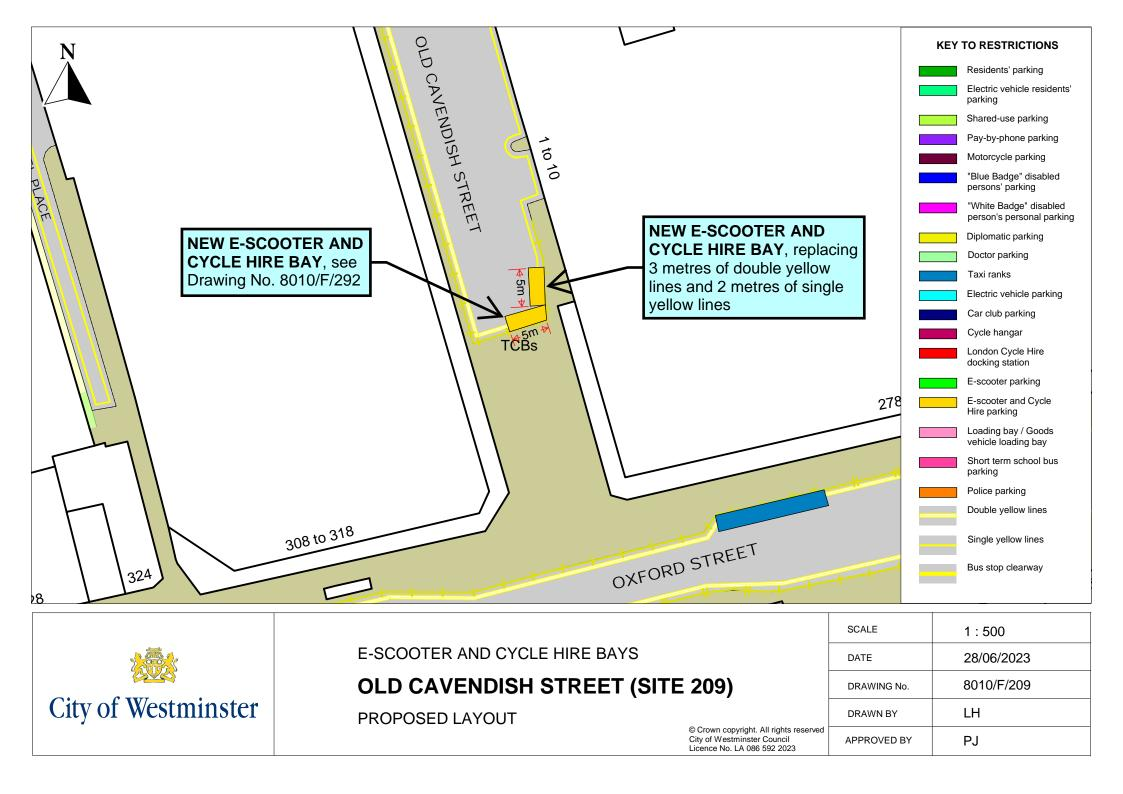
Licence No. LA 086 592 2023

PROPOSED LAYOUT







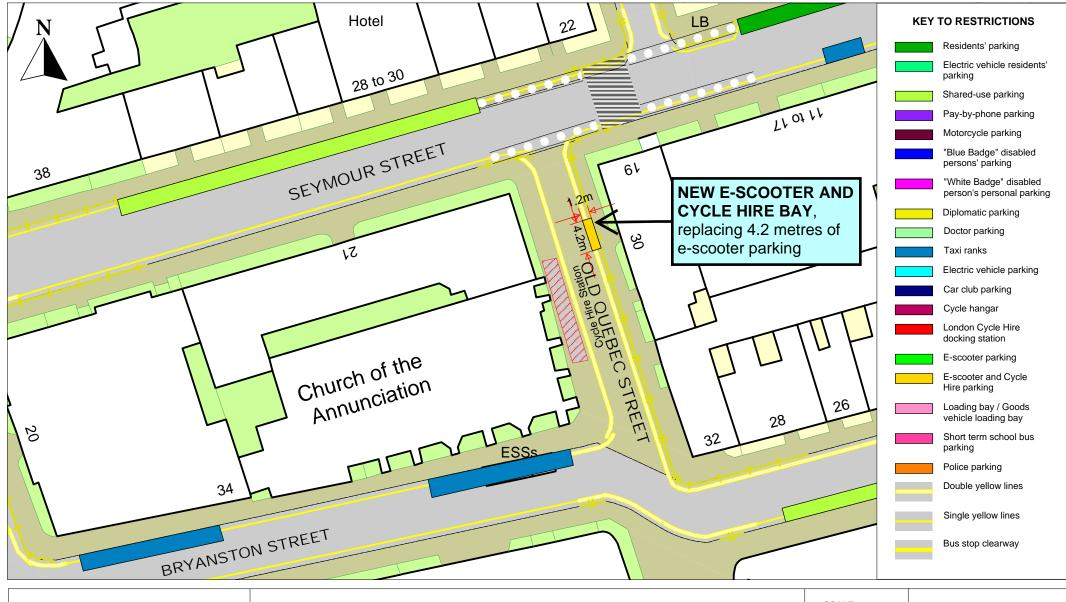




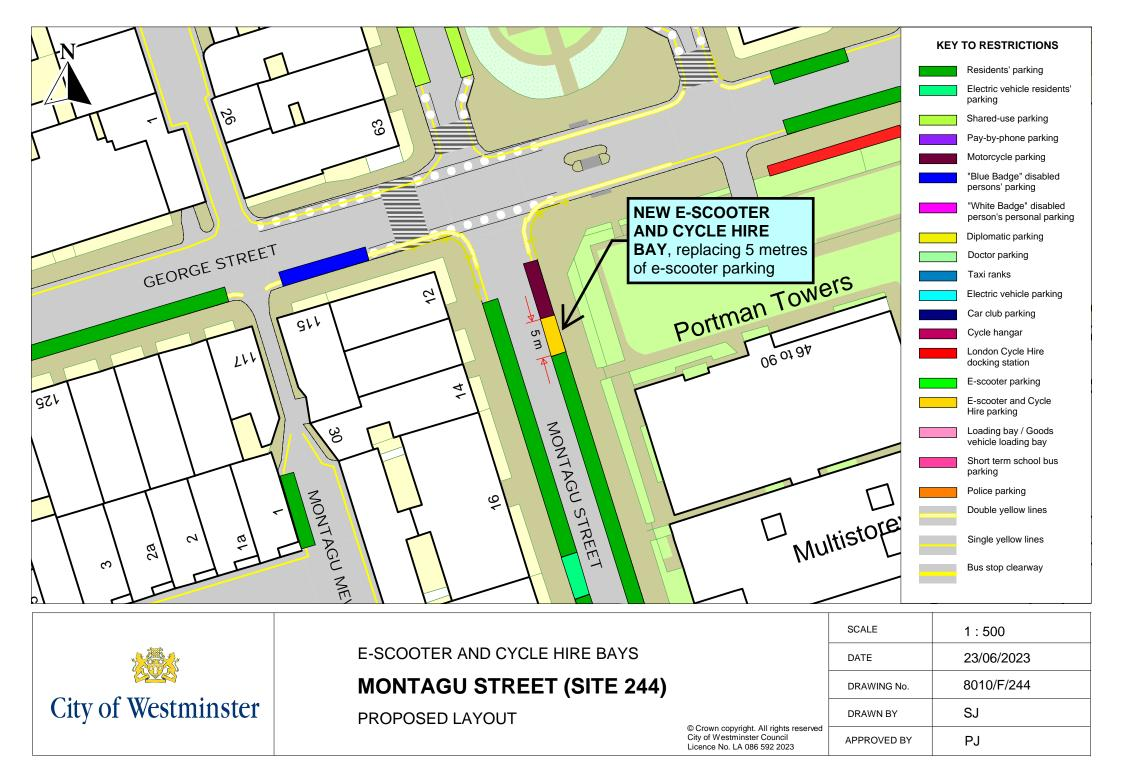
				SCALE	1 : 500
	E-SCOOTER AND CYCLE HIRE BAYS		DATE	14/07/2023	
		SUSSEX GARDENS (SITE 239)		DRAWING No.	8010/F/239
	City of Westminster	PROPOSED LAYOUT	© Crown copyright. All rights reserved	DRAWN BY	PJ
			City of Westminster Council Licence No. LA 086 592 2023	APPROVED BY	LH

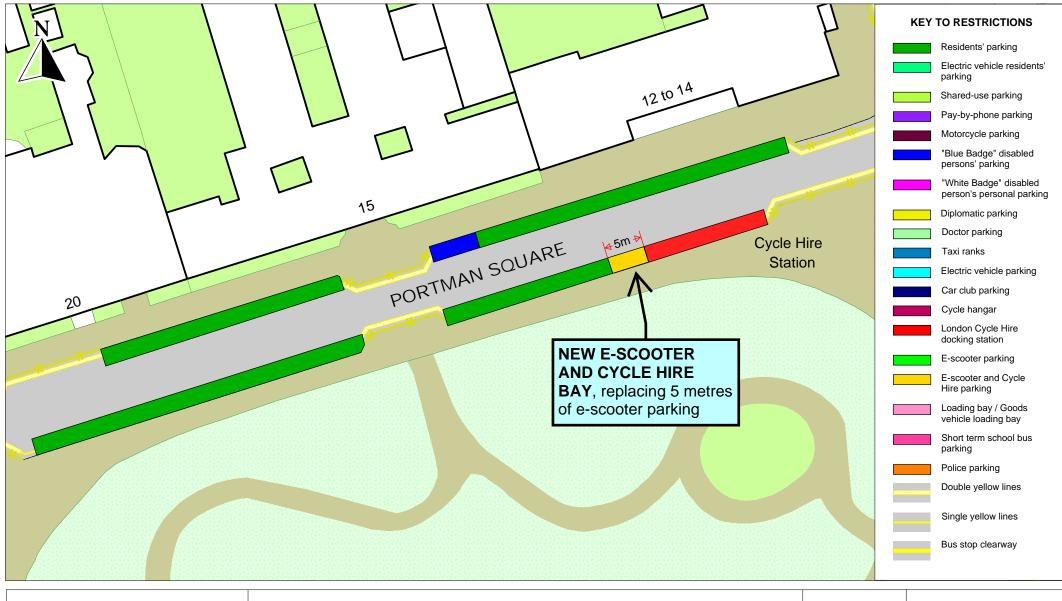


			SCALE	1 : 500
City of Westminster	E-SCOOTER AND CYCLE HIRE BAYS		DATE	07/07/2023
	NORFOLK CRESCENT (SITE 240)		DRAWING No.	8010/F/240
	PROPOSED LAYOUT		DRAWN BY	LH
		© Crown copyright. All rights reserved City of Westminster Council Licence No. LA 086 592 2023	APPROVED BY	PJ

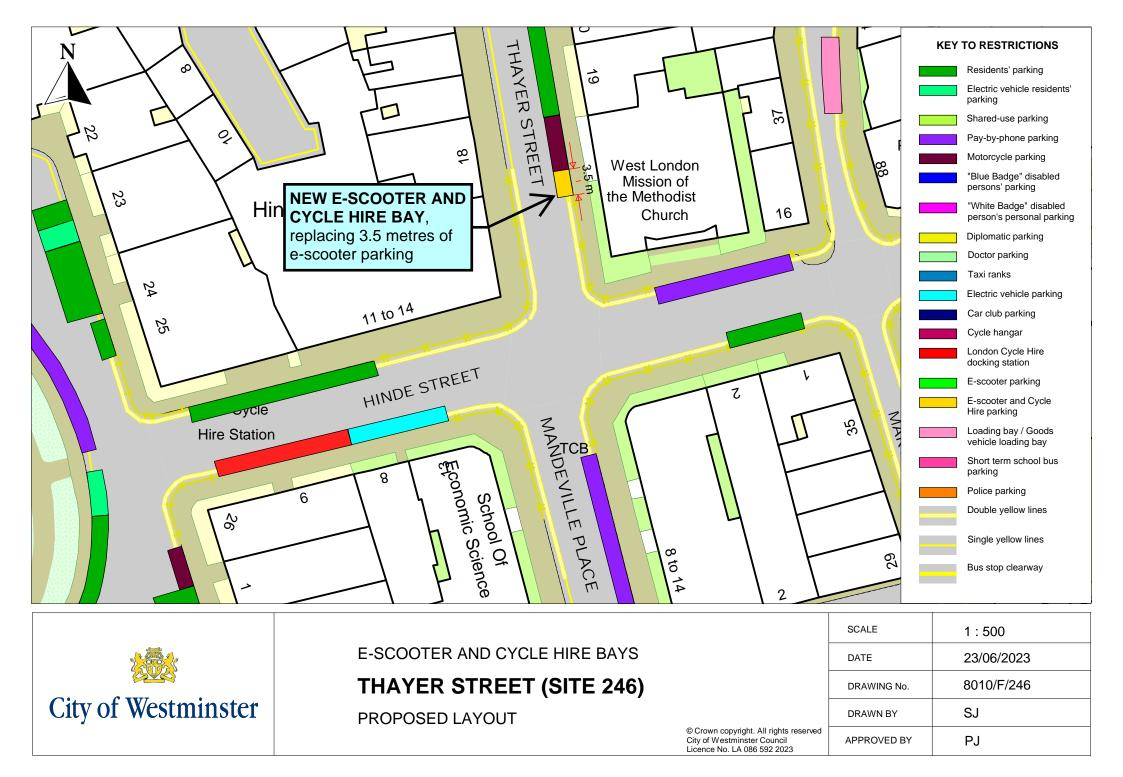


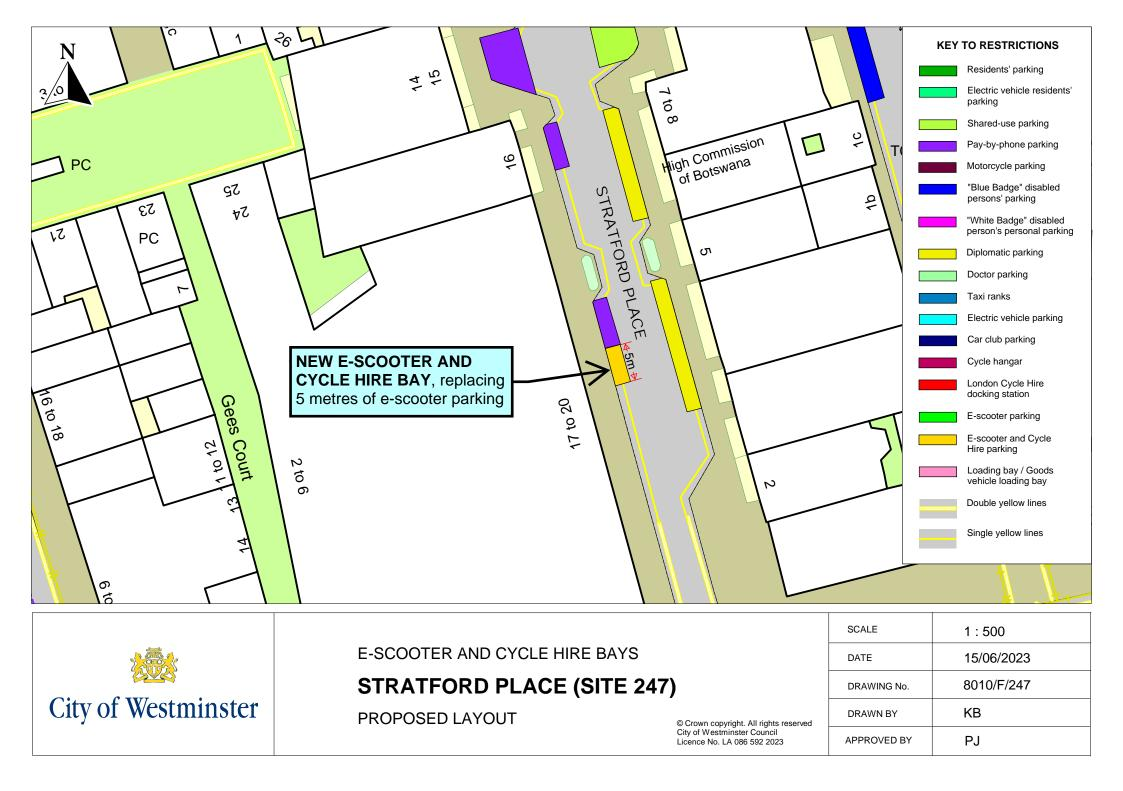
			SCALE	1 : 500
City of Westminster	E-SCOOTER AND CYCLE HIRE BAYS		DATE	16/06/2023
	OLD QUEBEC STREET (SITE 243)		DRAWING No.	8010/F/243
	PROPOSED LAYOUT	© Crown copyright. All rights reserved City of Westminster Council	DRAWN BY	КВ
		Licence No. LA 086 592 2023	APPROVED BY	PJ

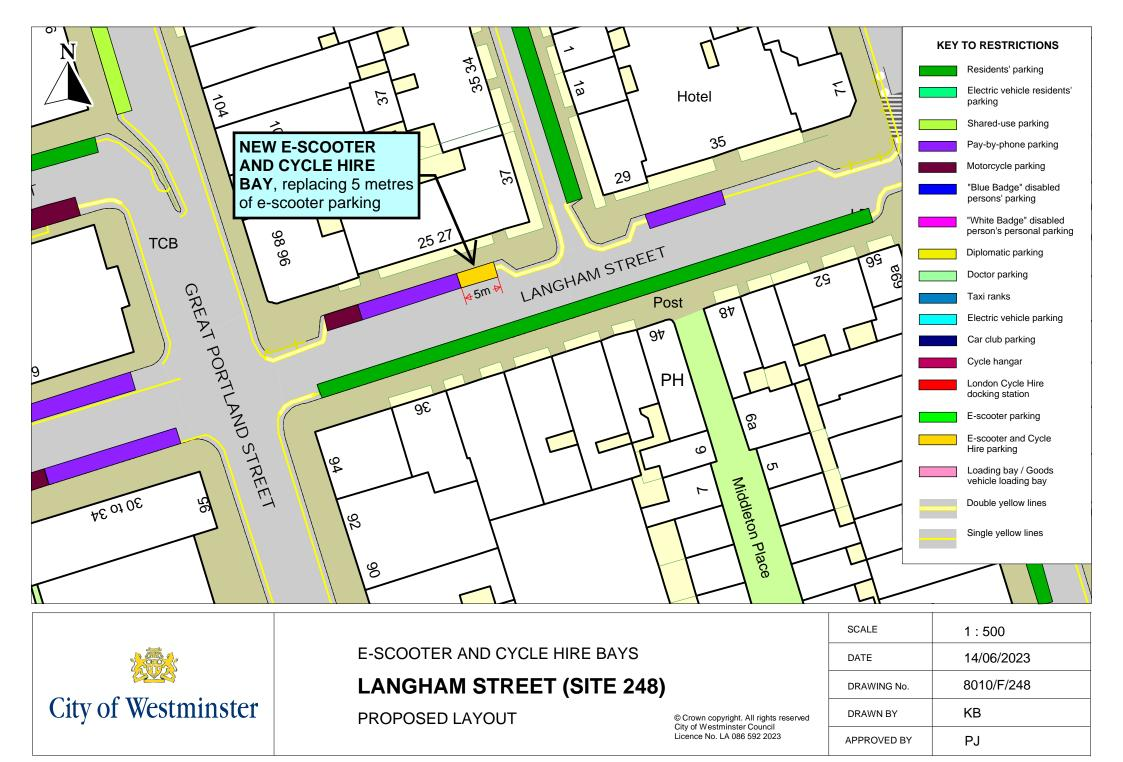


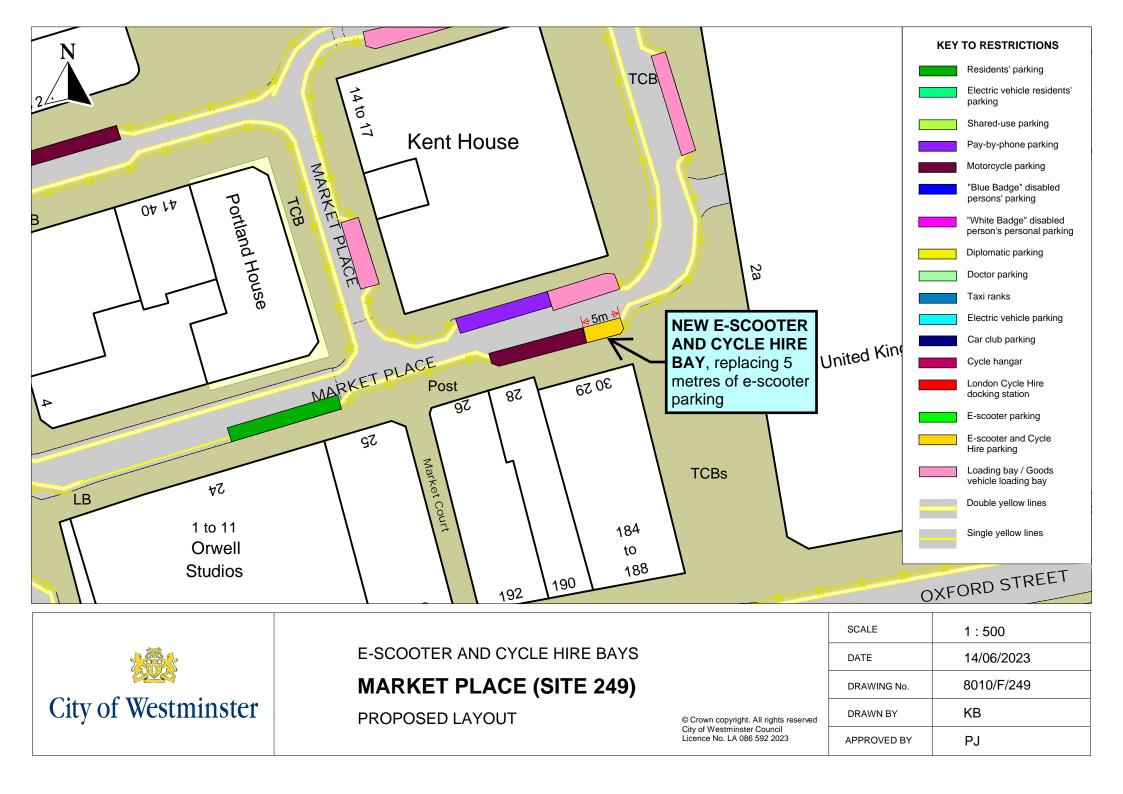


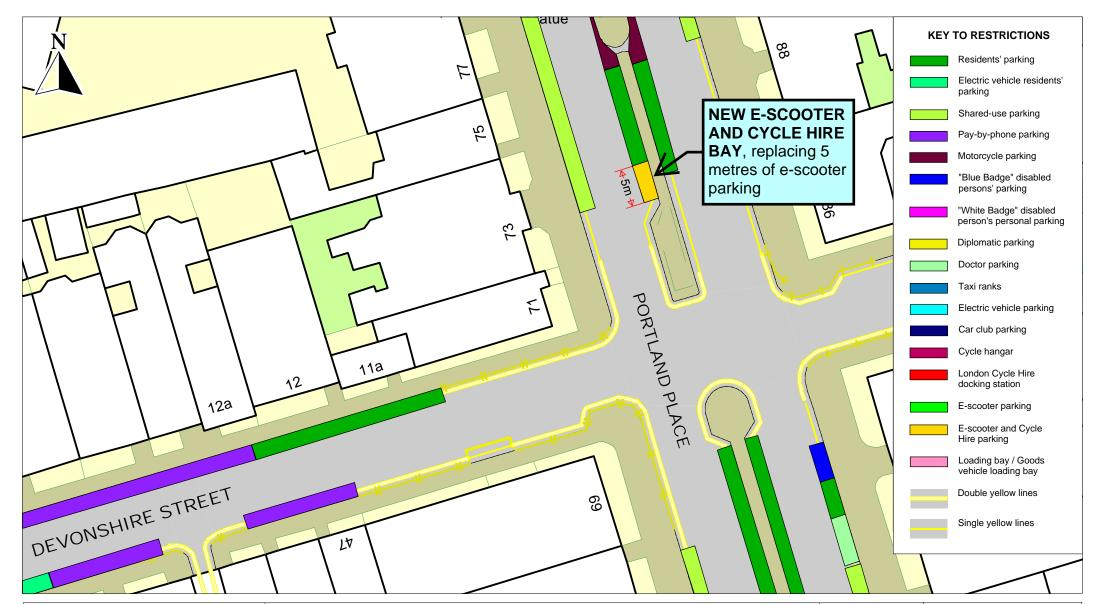
			SCALE	1 : 500
Kity of Westminster	E-SCOOTER AND CYCLE HIRE BAYS		DATE	23/06/2023
	PORTMAN SQUARE (SITE 245)		DRAWING No.	8010/F/245
	PROPOSED LAYOUT		DRAWN BY	SJ
		© Crown copyright. All rights reserved City of Westminster Council Licence No. LA 086 592 2023	APPROVED BY	PJ



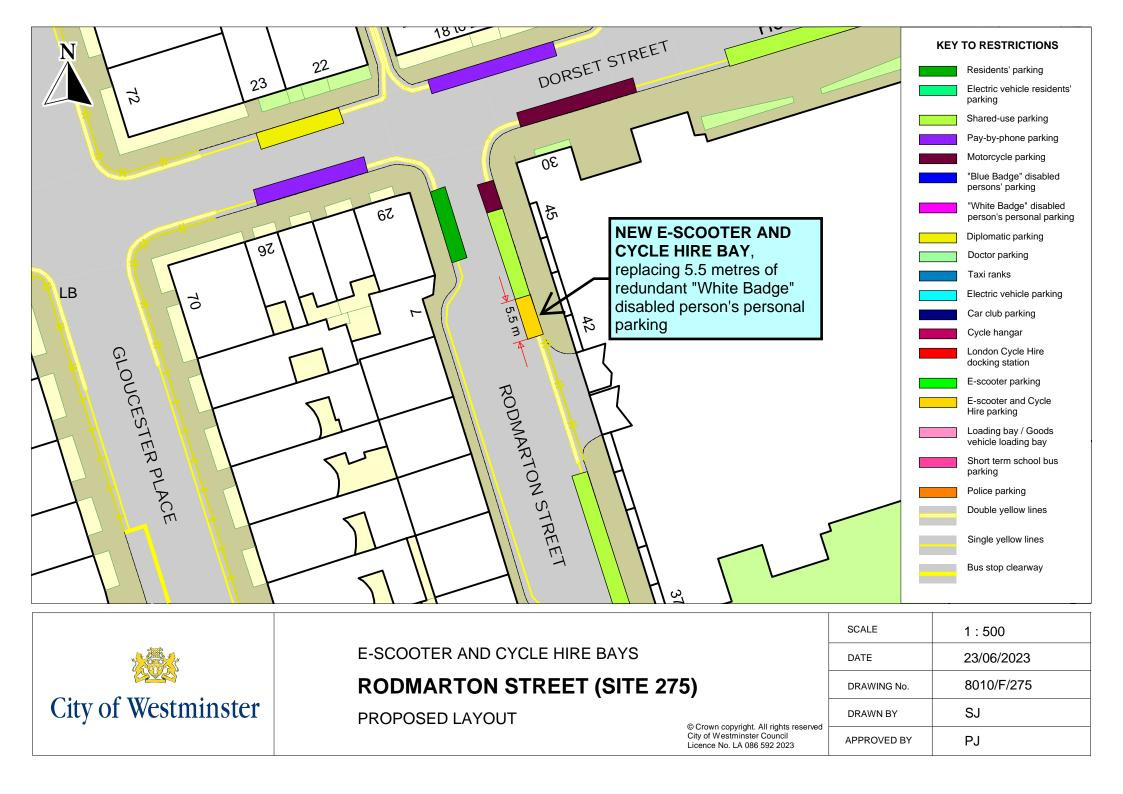


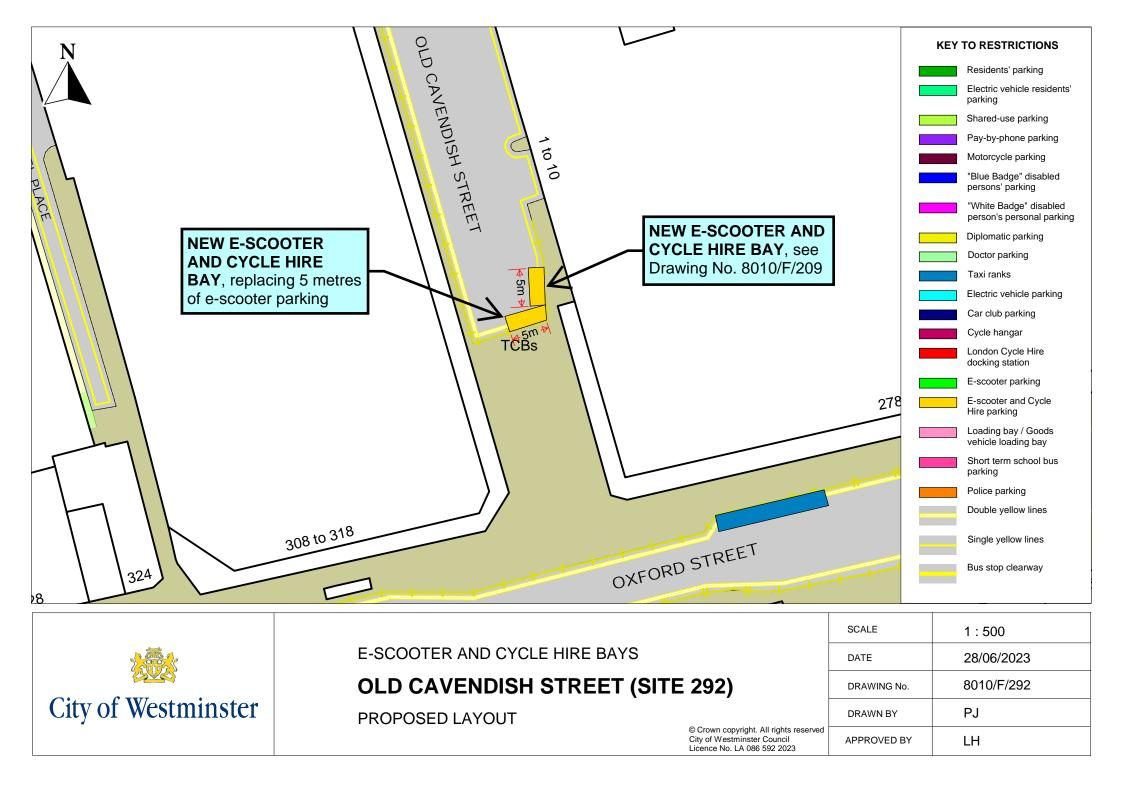


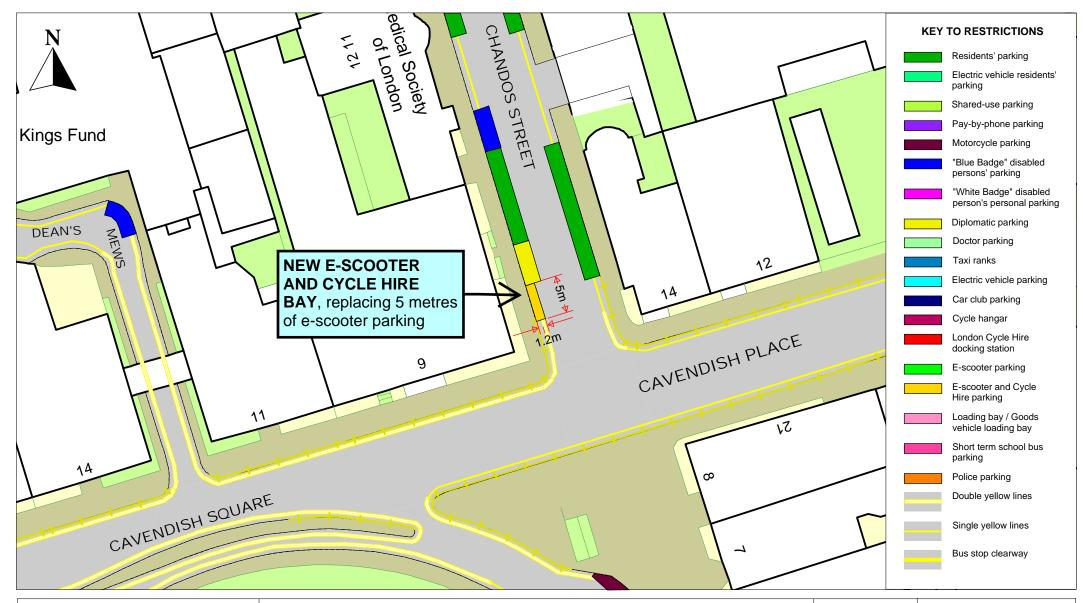




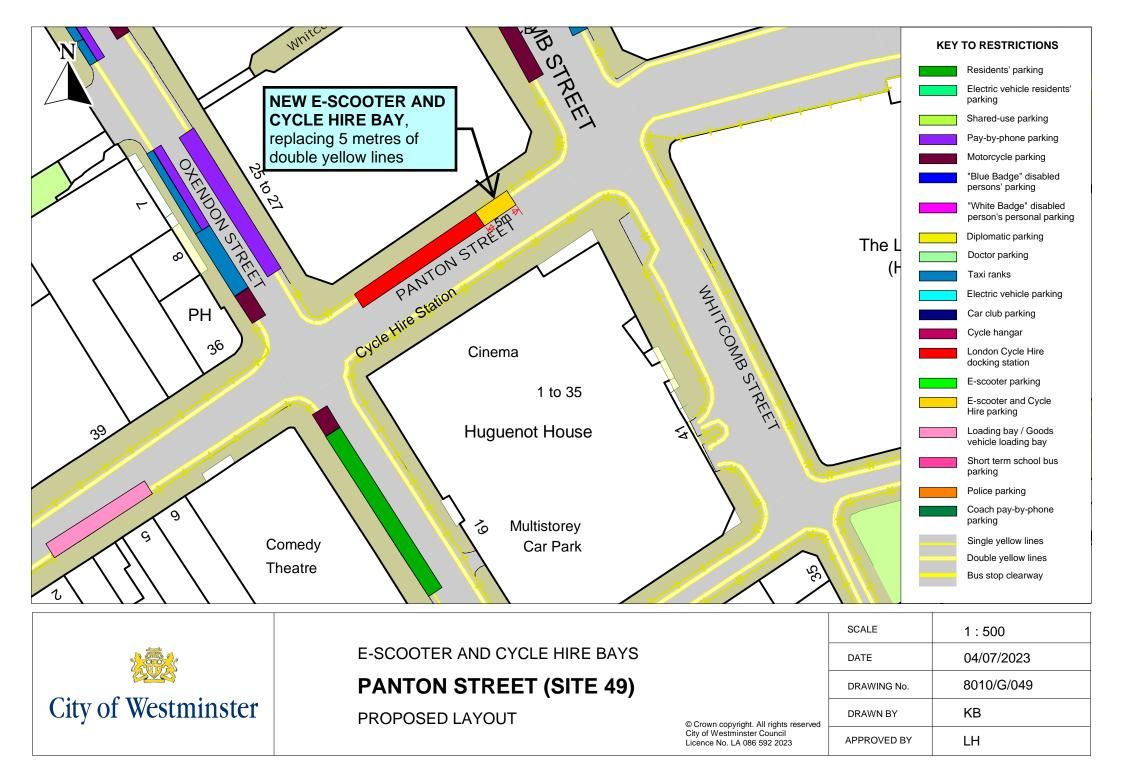
			SCALE	1 : 500
	E-SCOOTER AND CYCLE HIRE BAYS		DATE	15/06/2023
	PORTLAND PLACE (SITE 256		DRAWING No.	8010/F/256
City of Westminster	PROPOSED LAYOUT	© Crown copyright. All rights reserved	DRAWN BY	KB
		City of Westminster Council Licence No. LA 086 592 2023	APPROVED BY	PJ

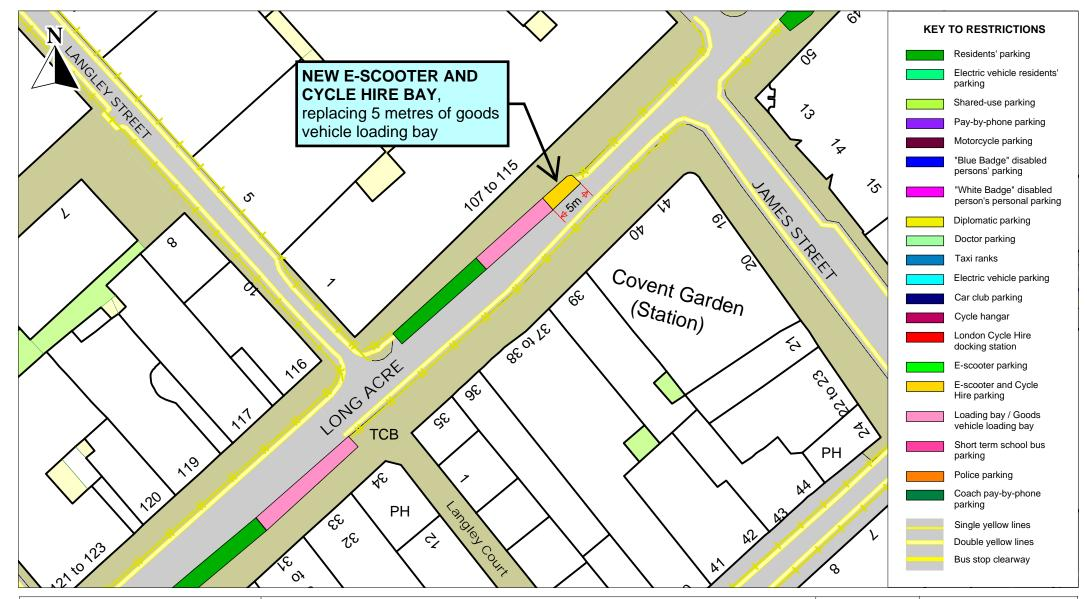






			SCALE	1 : 500
	E-SCOOTER AND CYCLE HIRE BAYS		DATE	07/07/2023
	CHANDOS STREET (SITE 293)		DRAWING No.	8010/F/293
City of Westminster	PROPOSED LAYOUT	© Crown copyright. All rights reserved	DRAWN BY	PJ
		City of Westminster Council Licence No. LA 086 592 2023	APPROVED BY	LH

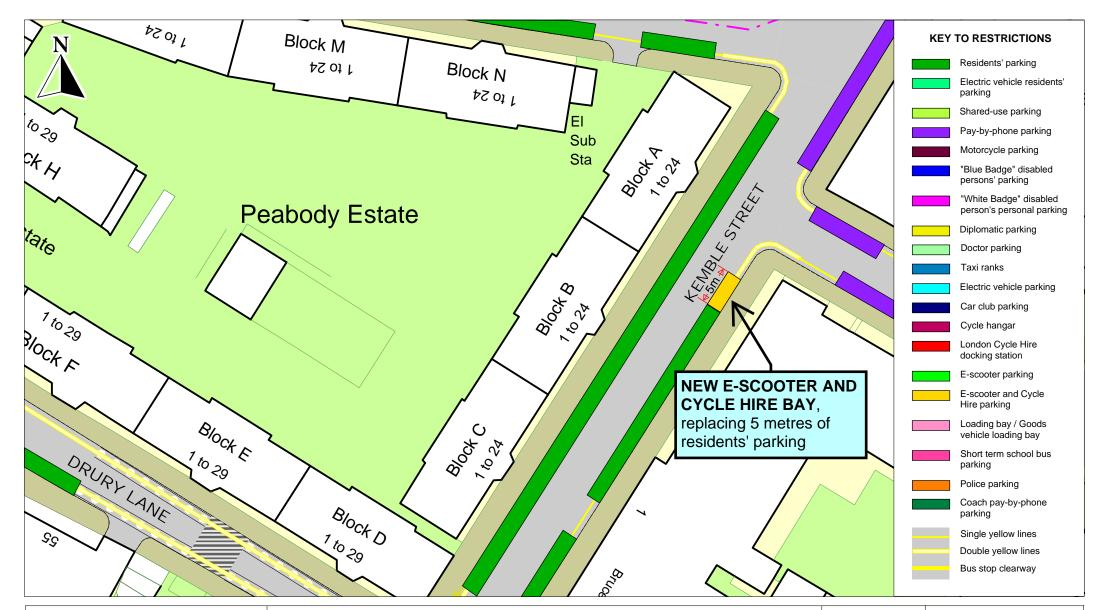




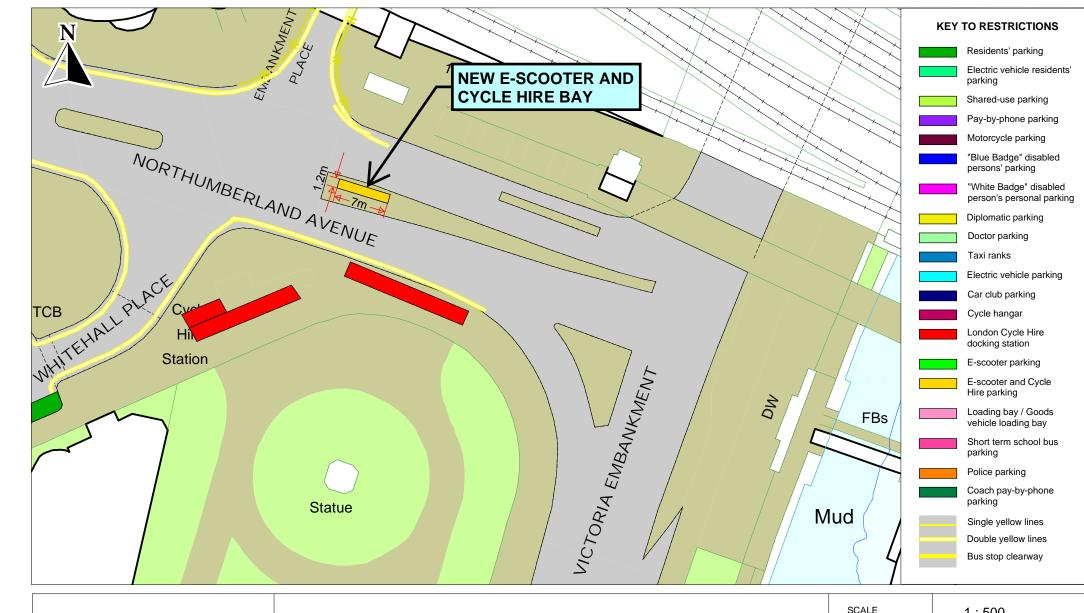
			SCALE	1 : 500
	E-SCOOTER AND CYCLE HIRE BAYS		DATE	04/07/2023
	LONG ACRE (SITE 51)		DRAWING No.	8010/G/051
City of Westminster	PROPOSED LAYOUT	© Crown copyright. All rights reserved	DRAWN BY	КВ
		City of Westminster Council Licence No. LA 086 592 2023	APPROVED BY	LH



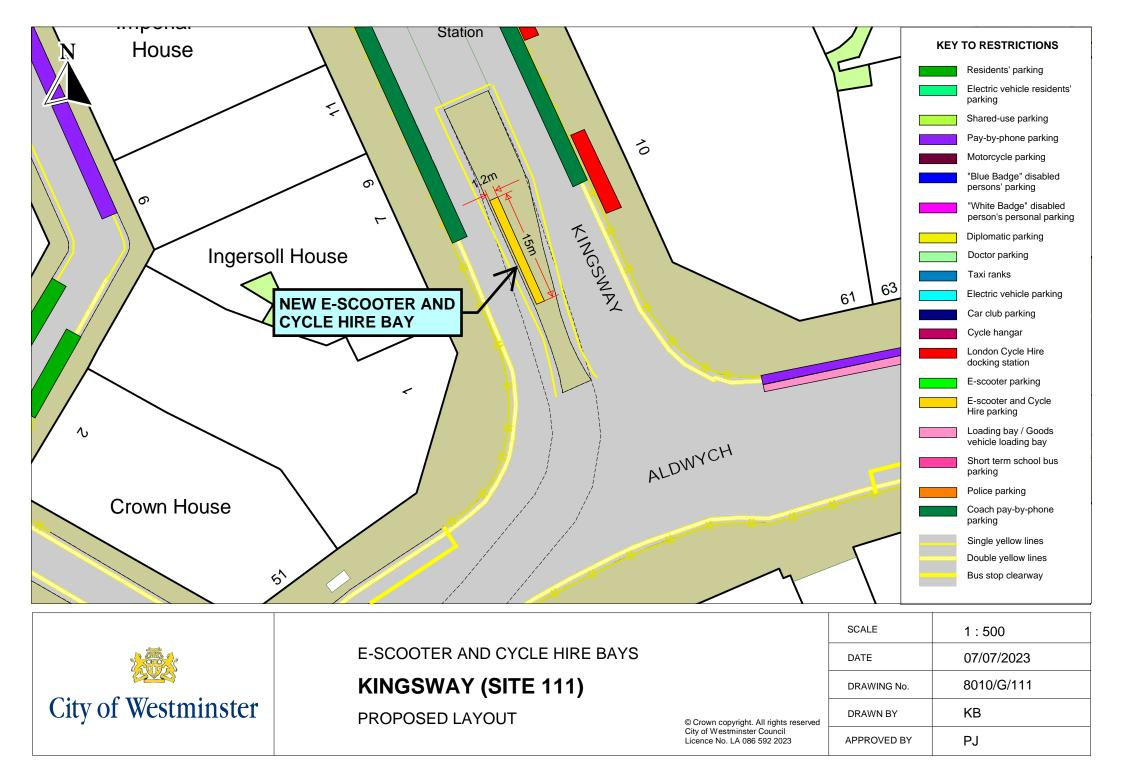


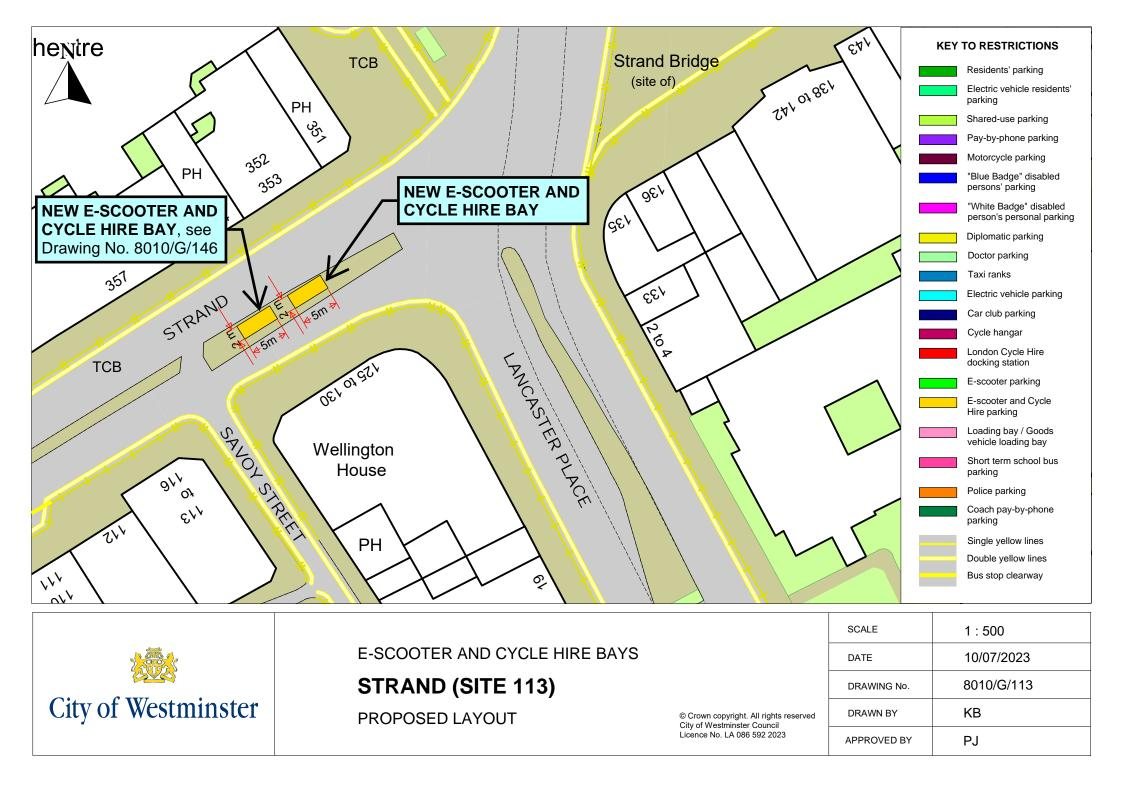


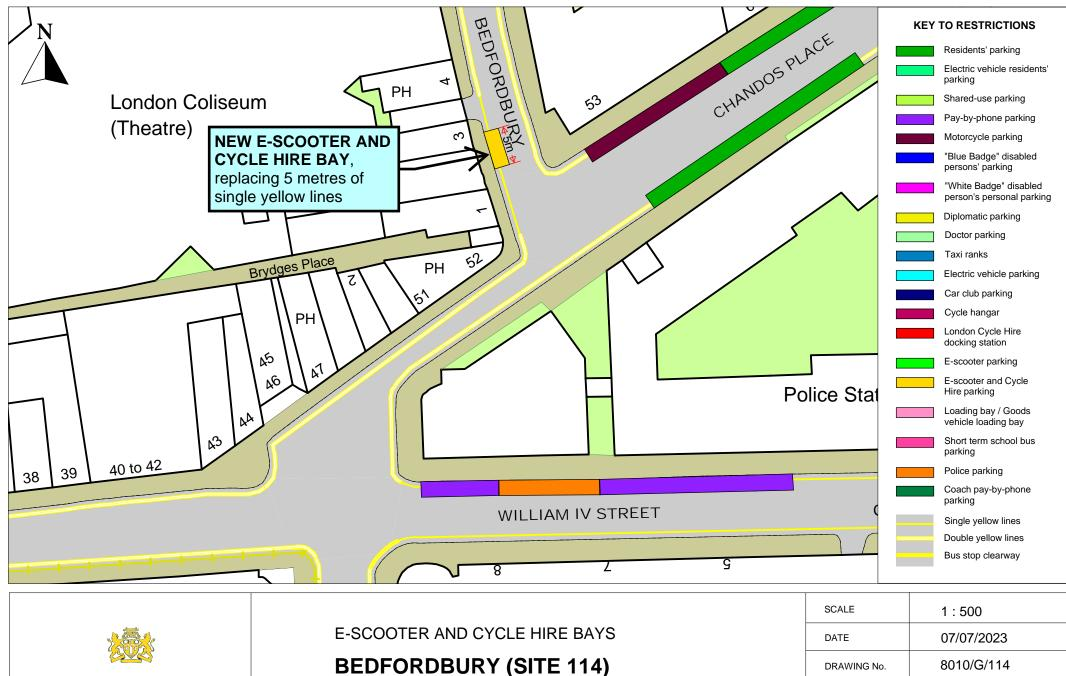
			SCALE	1 : 500
	E-SCOOTER AND CYCLE HIRE BAYS		DATE	04/07/2023
	KEMBLE STREET (SITE 81)		DRAWING No.	8010/G/081
City of Westminster	PROPOSED LAYOUT	© Crown copyright. All rights reserved	DRAWN BY	КВ
		City of Westminster Council Licence No. LA 086 592 2023	APPROVED BY	LH



			SCALE	1 : 500
	E-SCOOTER AND CYCLE HIRE BA	YS	DATE	07/07/2023
	NORTHUMBERLAND AVE	NUE (SITE 83)	DRAWING No.	8010/G/083
City of Westminster	PROPOSED LAYOUT	© Crown copyright. All rights reserved	DRAWN BY	KB
		City of Westminster Council Licence No. LA 086 592 2023	APPROVED BY	PJ



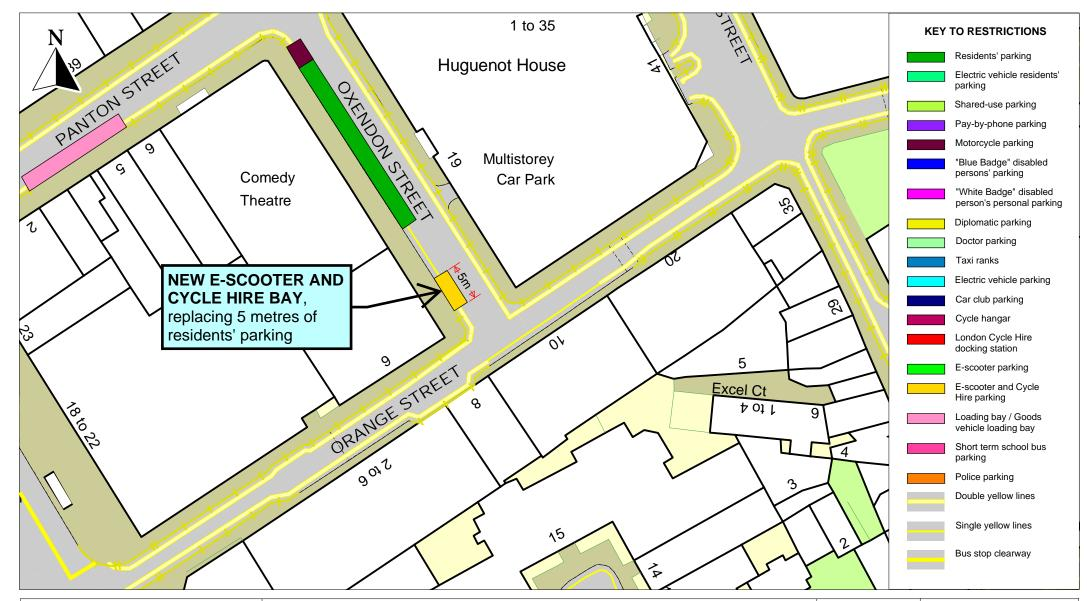




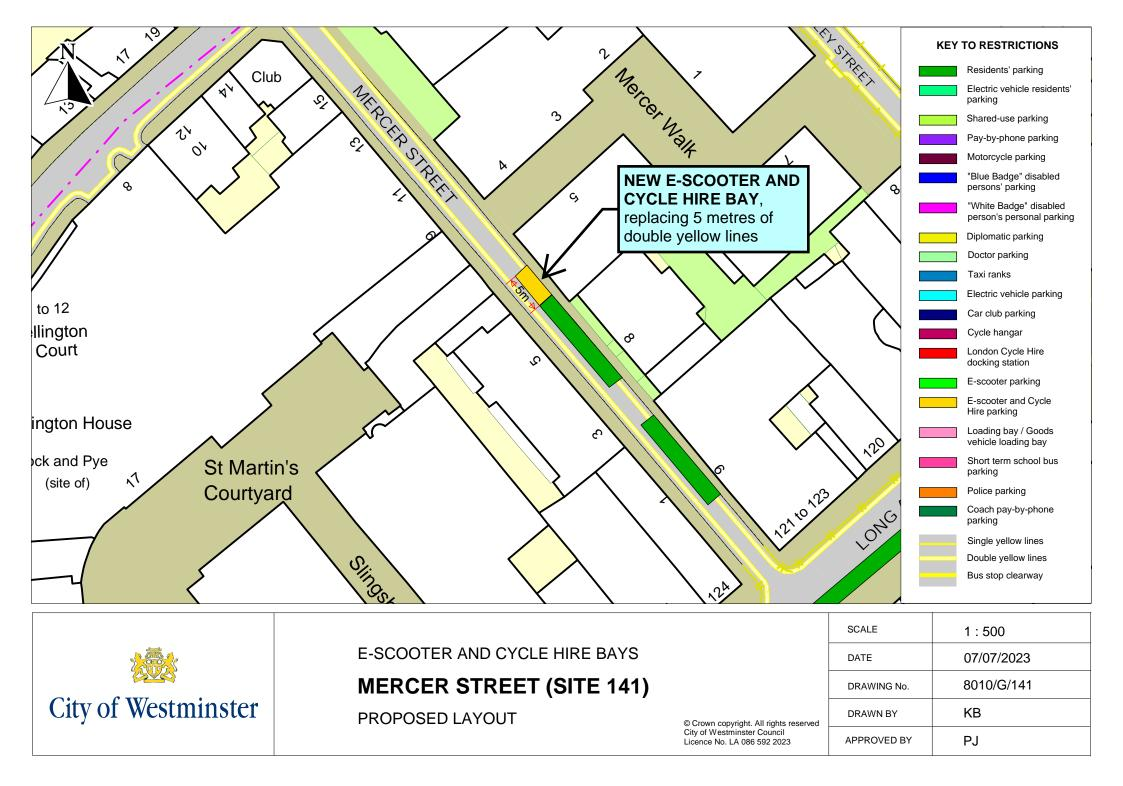
City of Westminster

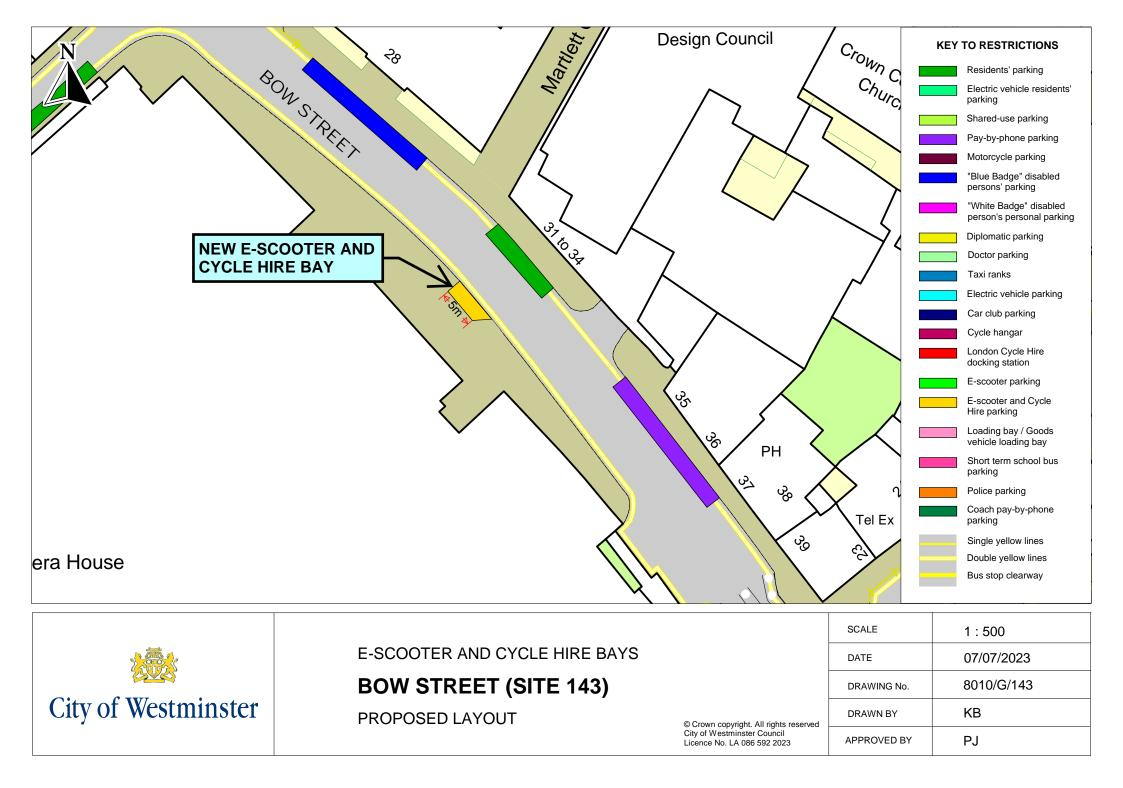
© Crown copyright. All rights reserved City of Westminster Council Licence No. LA 086 592 2023

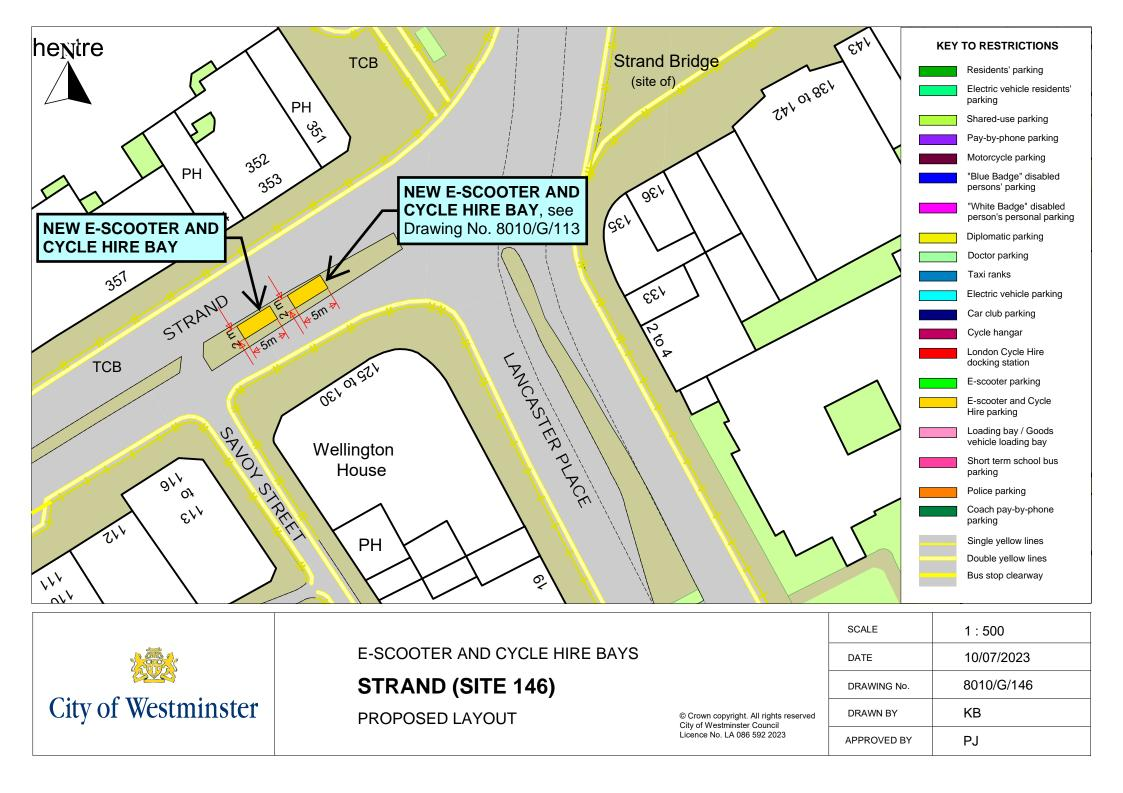
SCALE	1 : 500
DATE	07/07/2023
DRAWING No.	8010/G/114
DRAWN BY	KB
APPROVED BY	PJ

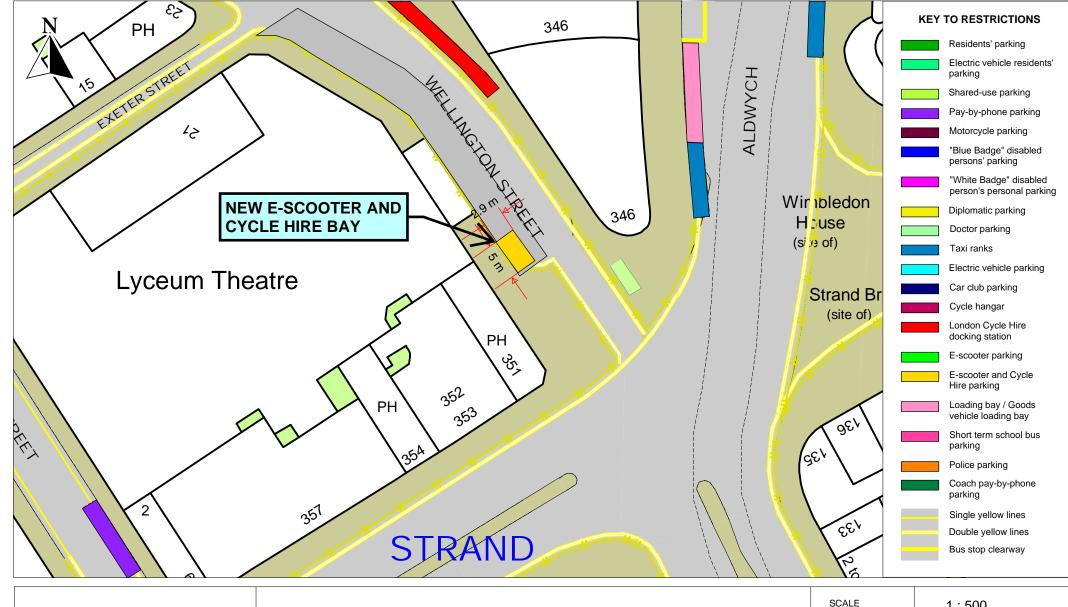


			SCALE	1 : 500
	E-SCOOTER AND CYCLE HIRE BAYS	-	DATE	30/06/2023
	OXENDON STREET (SITE 133)		DRAWING No.	8010/G/133
City of Westminster	PROPOSED LAYOUT		DRAWN BY	LH
		© Crown copyright. All rights reserved City of Westminster Council Licence No. LA 086 592 2023	APPROVED BY	PJ

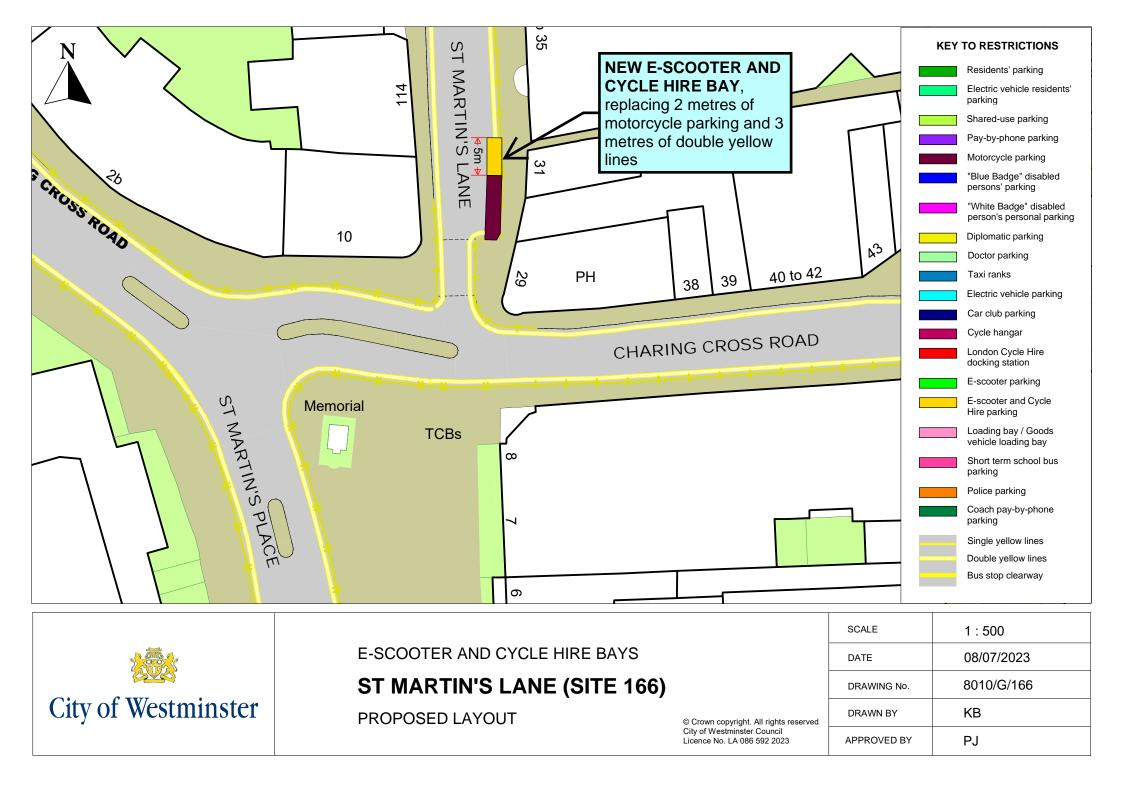


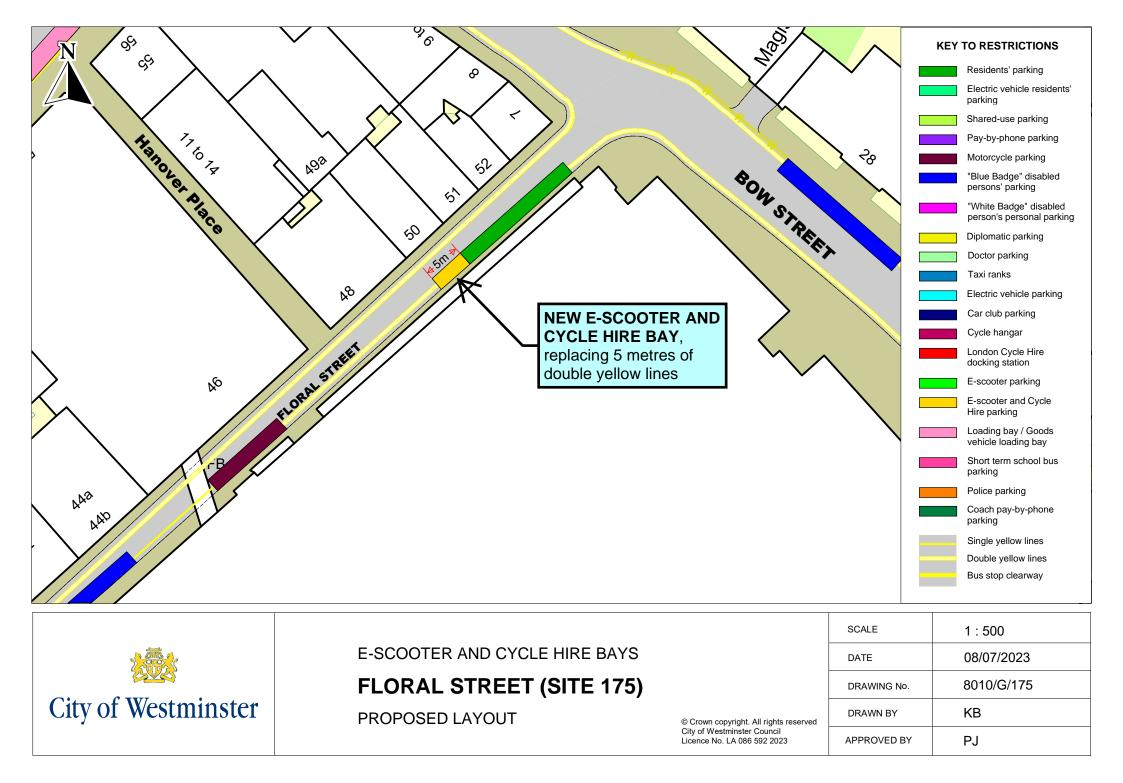


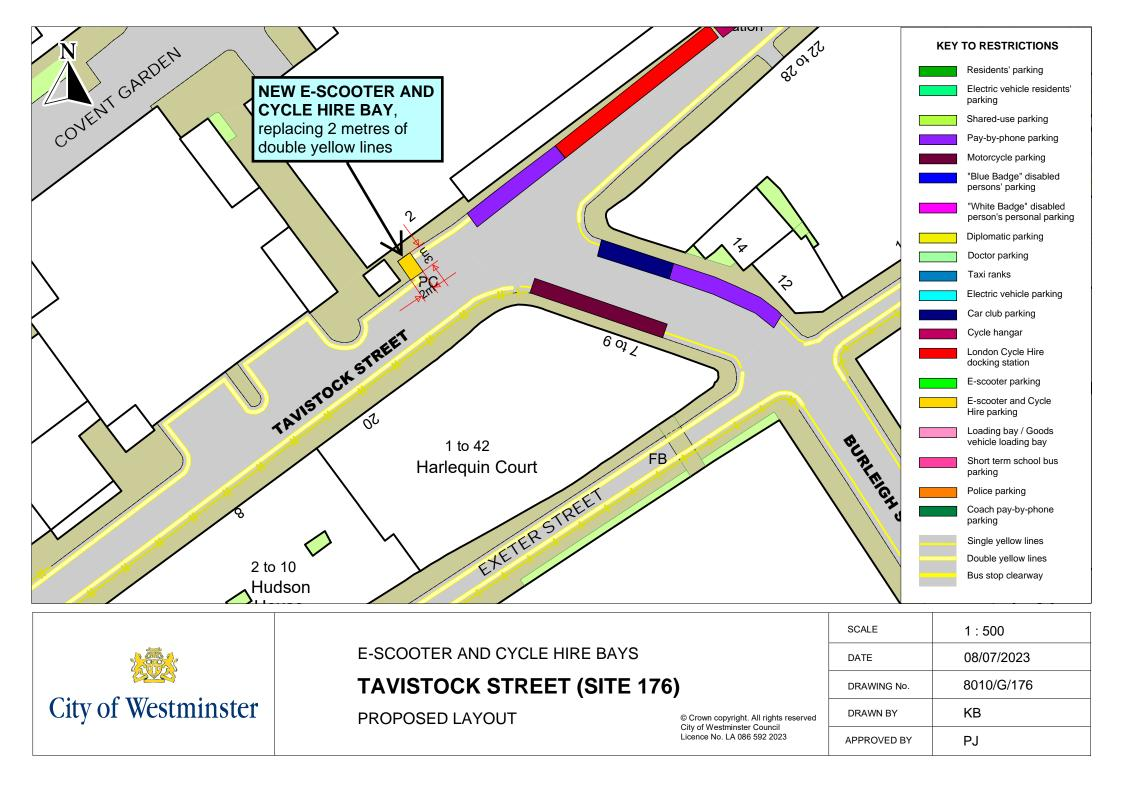


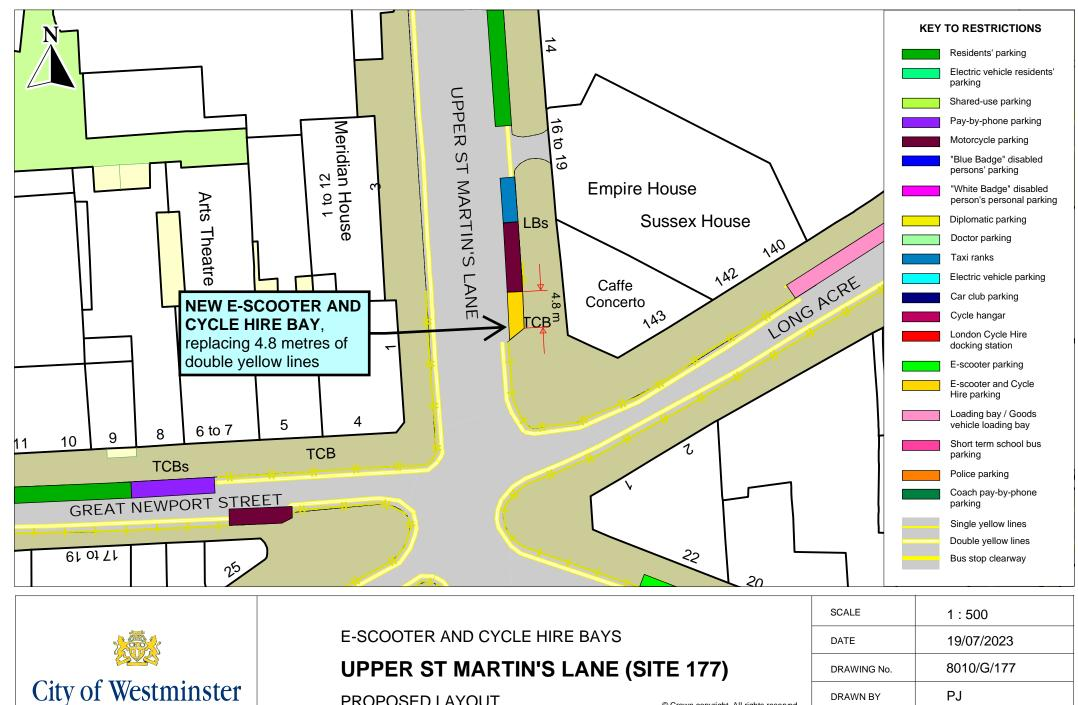








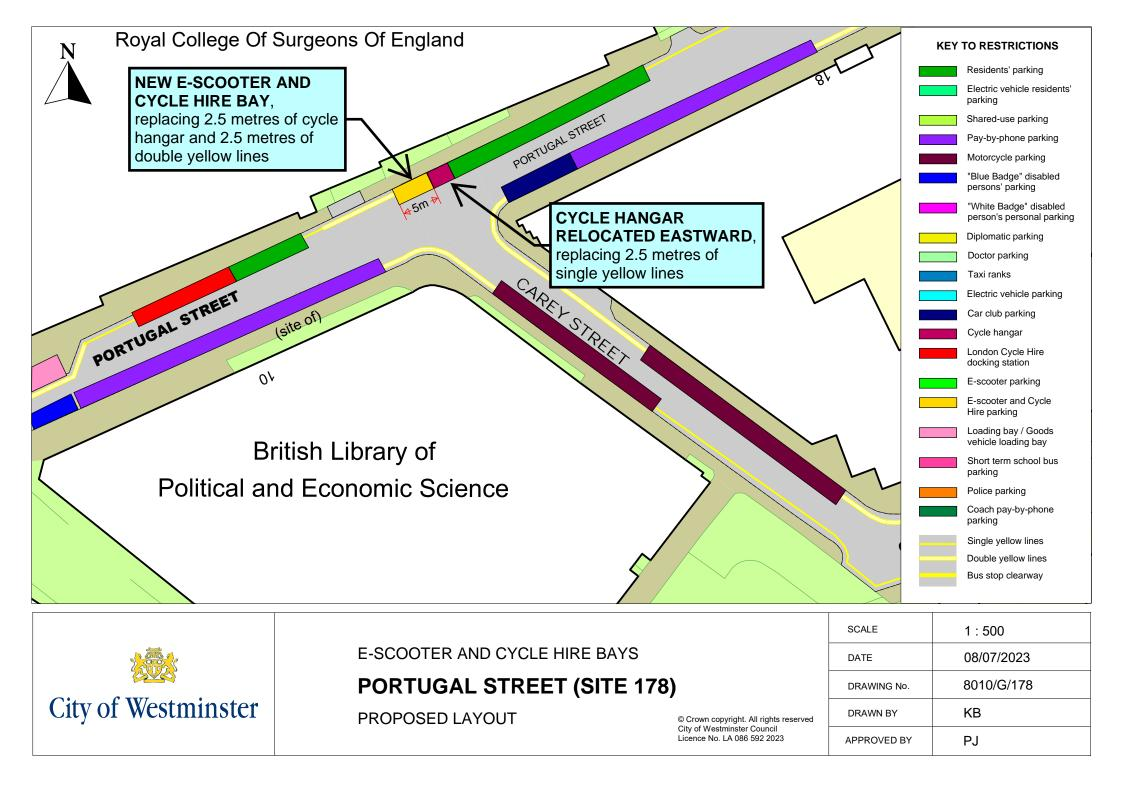


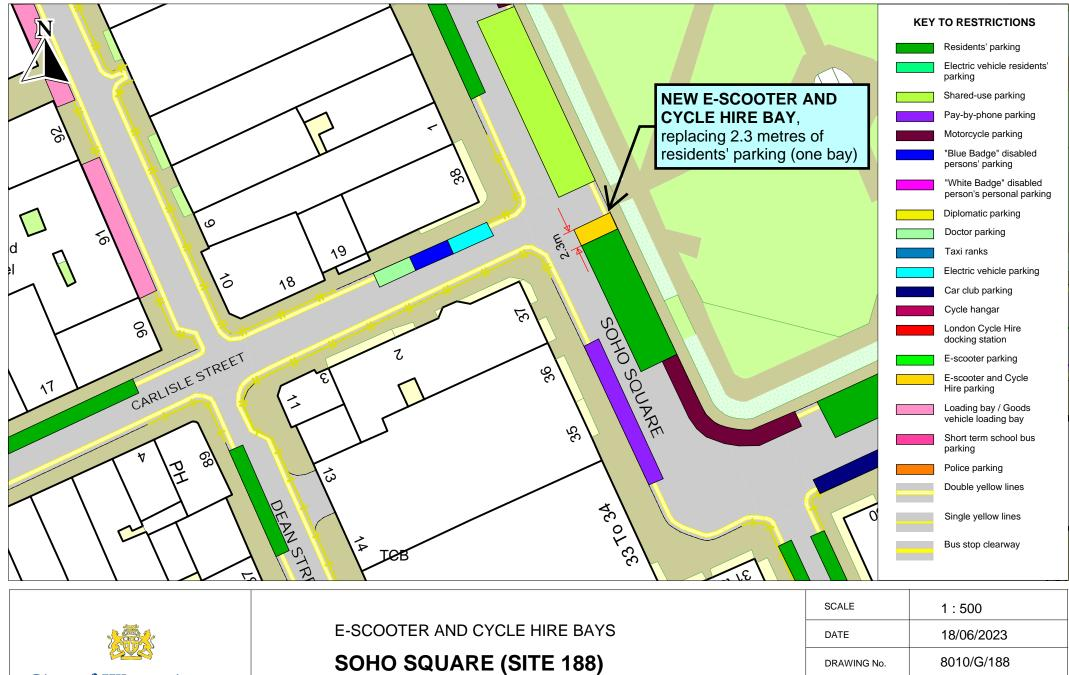


© Crown copyright. All rights reserved City of Westminster Council Licence No. LA 086 592 2023

APPROVED BY

LH

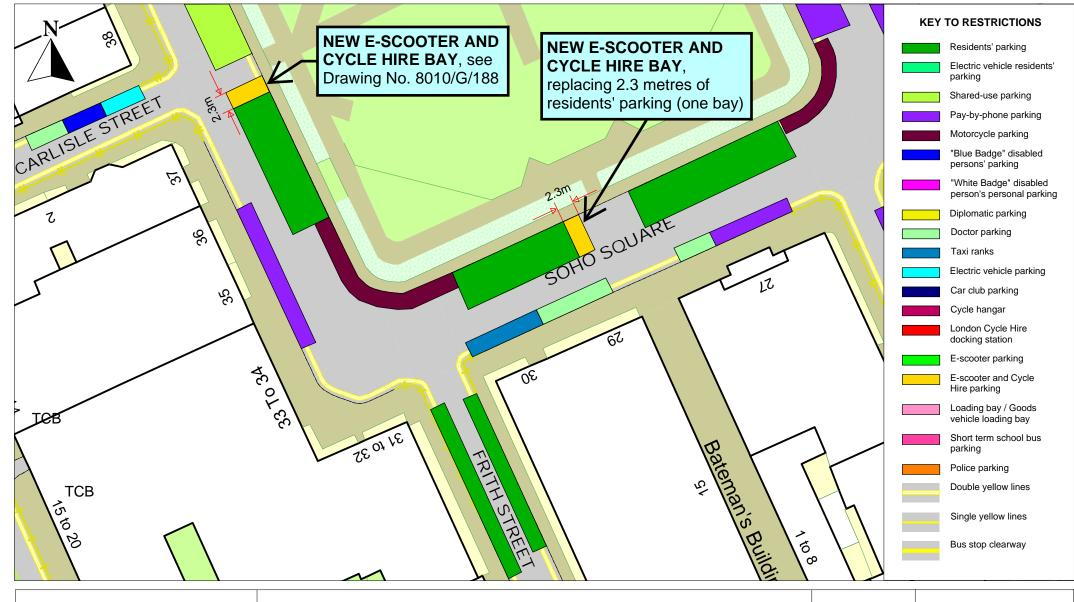




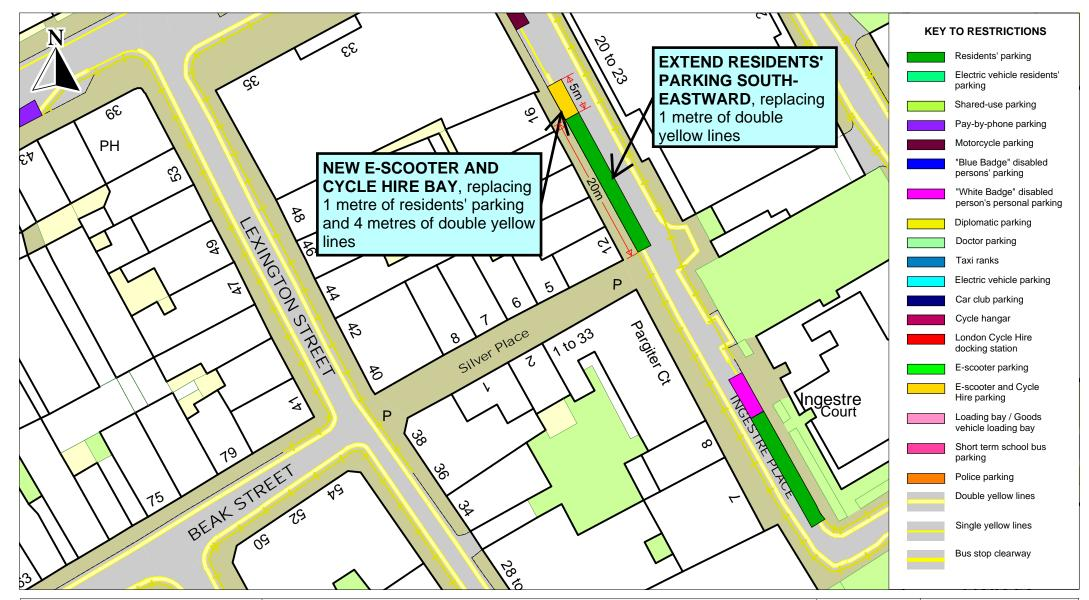
City of Westminster

© Crown copyright. All rights reserved City of Westminster Council Licence No. LA 086 592 2023

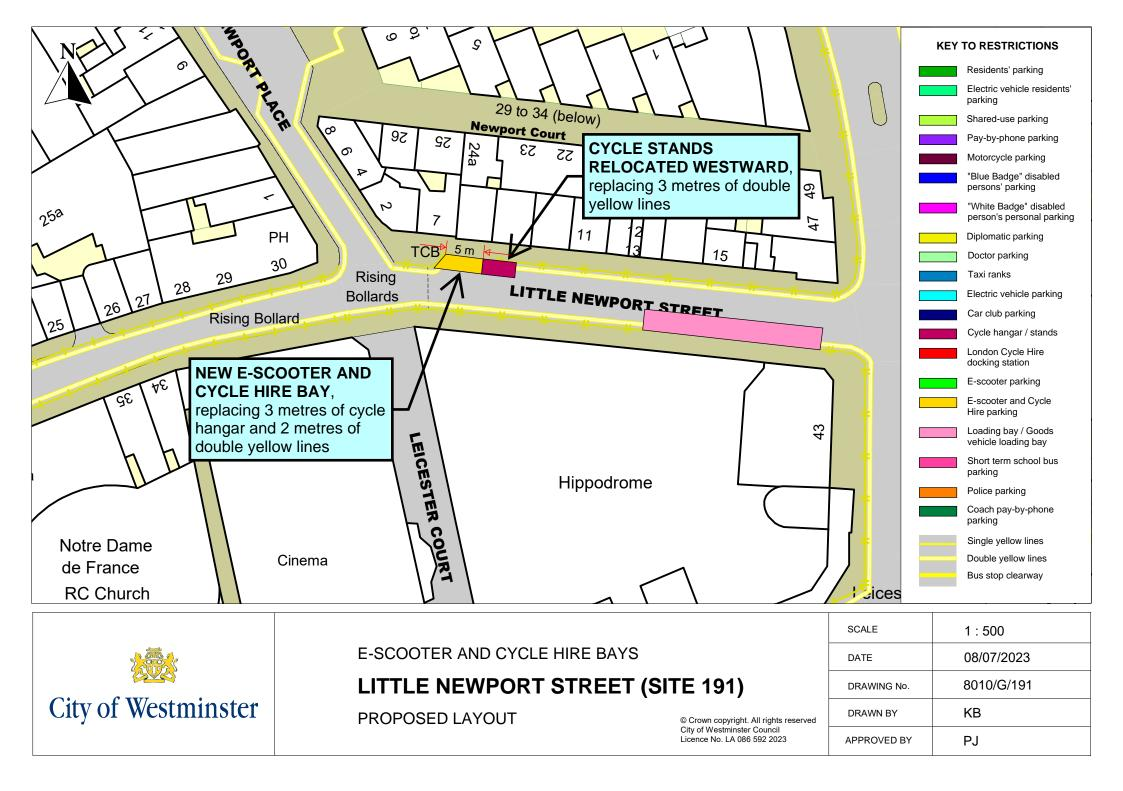
SCALE	1 : 500
DATE	18/06/2023
DRAWING No.	8010/G/188
DRAWN BY	KB
APPROVED BY	LH

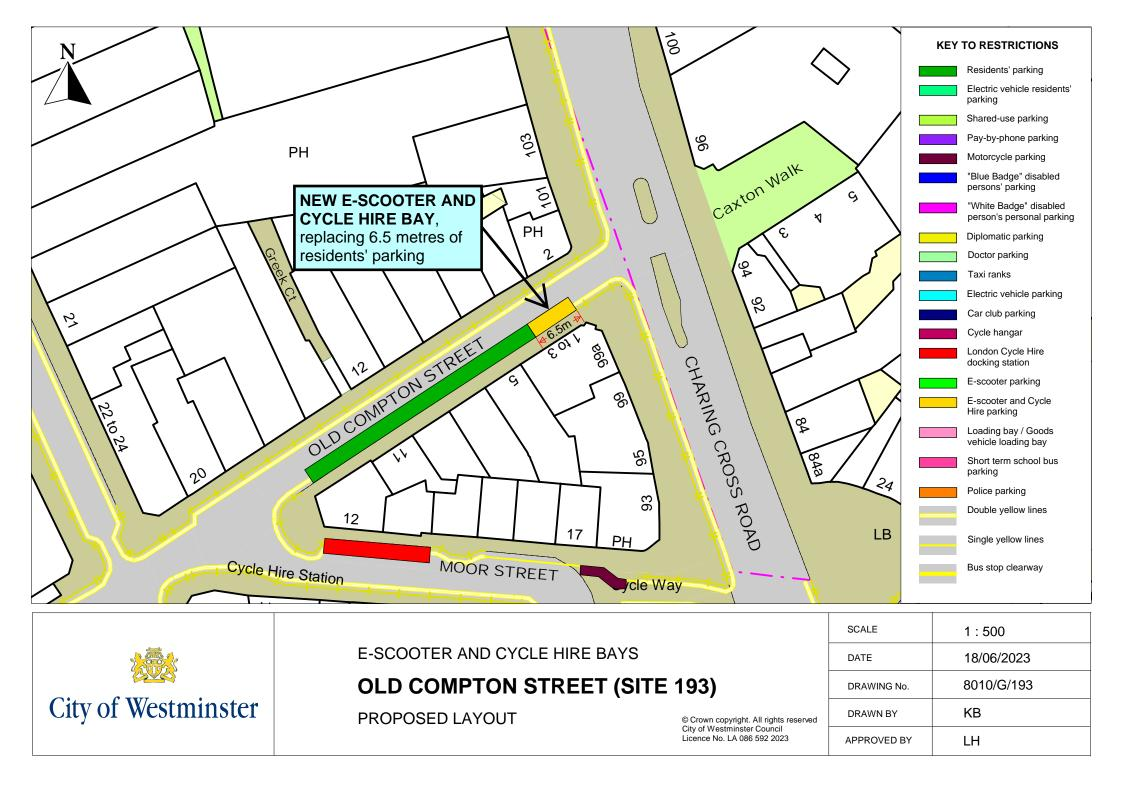


SCALE 1:500 **E-SCOOTER AND CYCLE HIRE BAYS** DATE 18/06/2023 SOHO SQUARE (SITE 189) 8010/G/189 DRAWING No. City of Westminster KB PROPOSED LAYOUT DRAWN BY © Crown copyright. All rights reserved City of Westminster Council Licence No. LA 086 592 2023 APPROVED BY LH



			SCALE	1 : 500
	E-SCOOTER AND CYCLE HIRE BAYS		DATE	18/06/2023
	INGESTRE PLACE (SITE 190)		DRAWING No.	8010/G/190
City of Westminster	PROPOSED LAYOUT	© Crown copyright. All rights reserved City of Westminster Council	DRAWN BY	КВ
		Licence No. LA 086 592 2023	APPROVED BY	LH









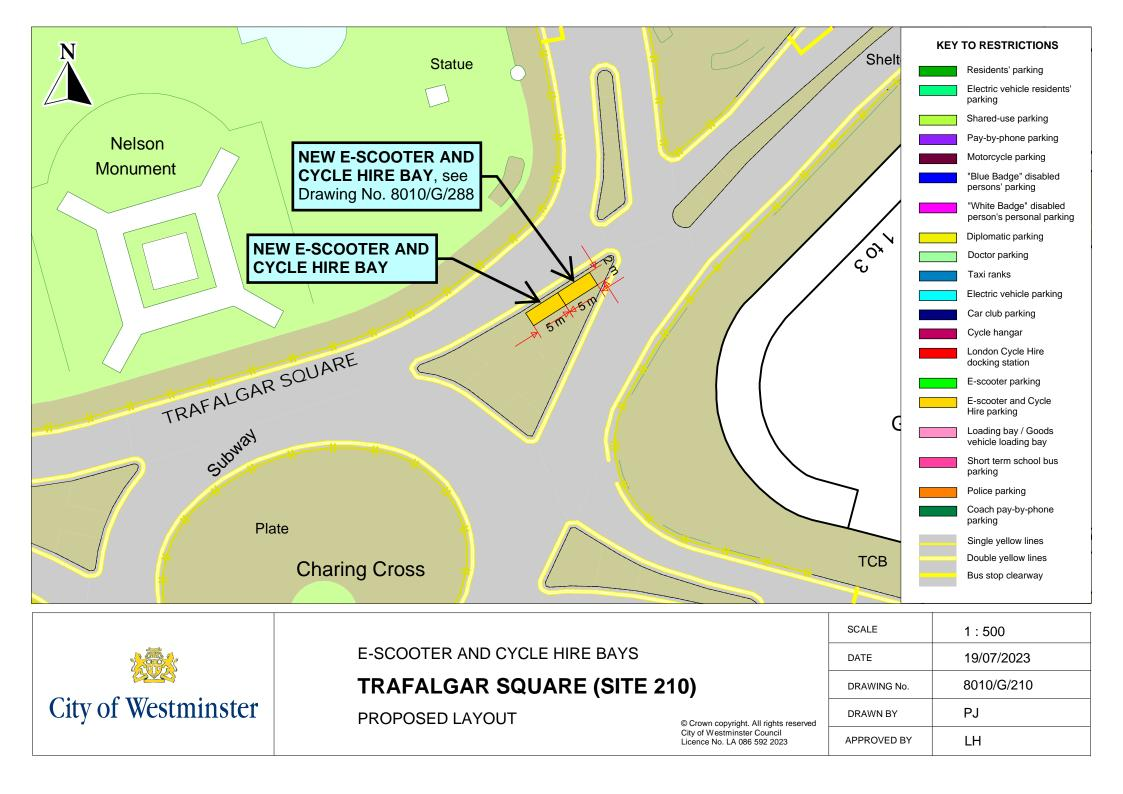
WARWICK STREET (SITE 195)

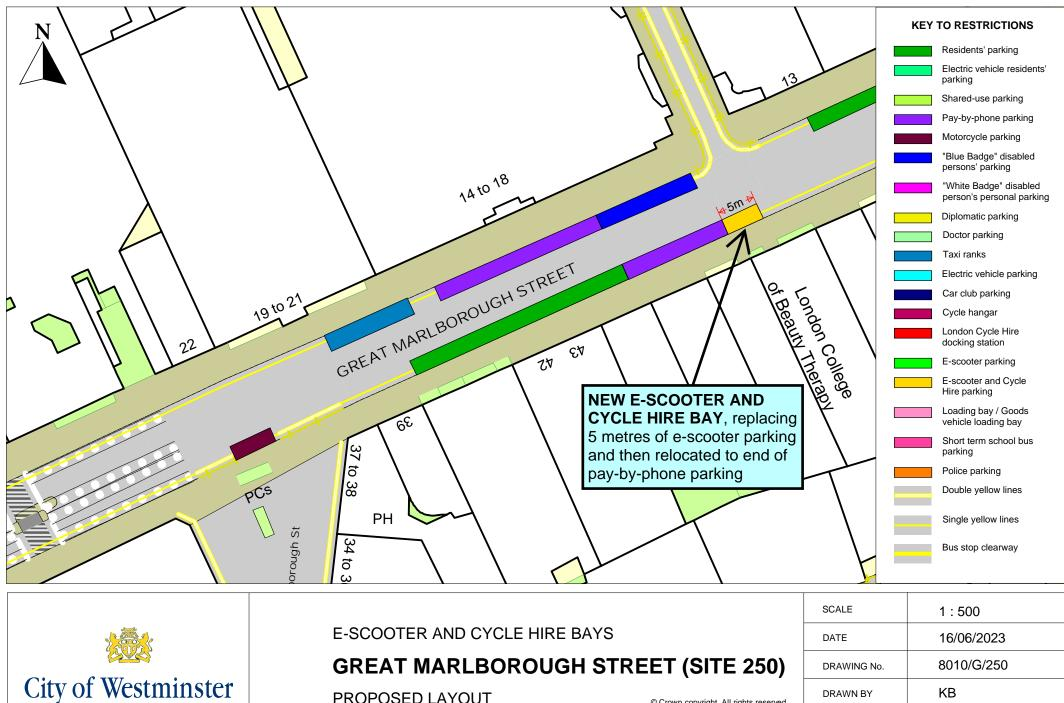
PROPOSED LAYOUT

City of Westminster

© Crown copyright. All rights reserved City of Westminster Council Licence No. LA 086 592 2023

SCALE	1 : 500
DATE	18/06/2023
DRAWING No.	8010/G/195
DRAWN BY	KB
APPROVED BY	LH

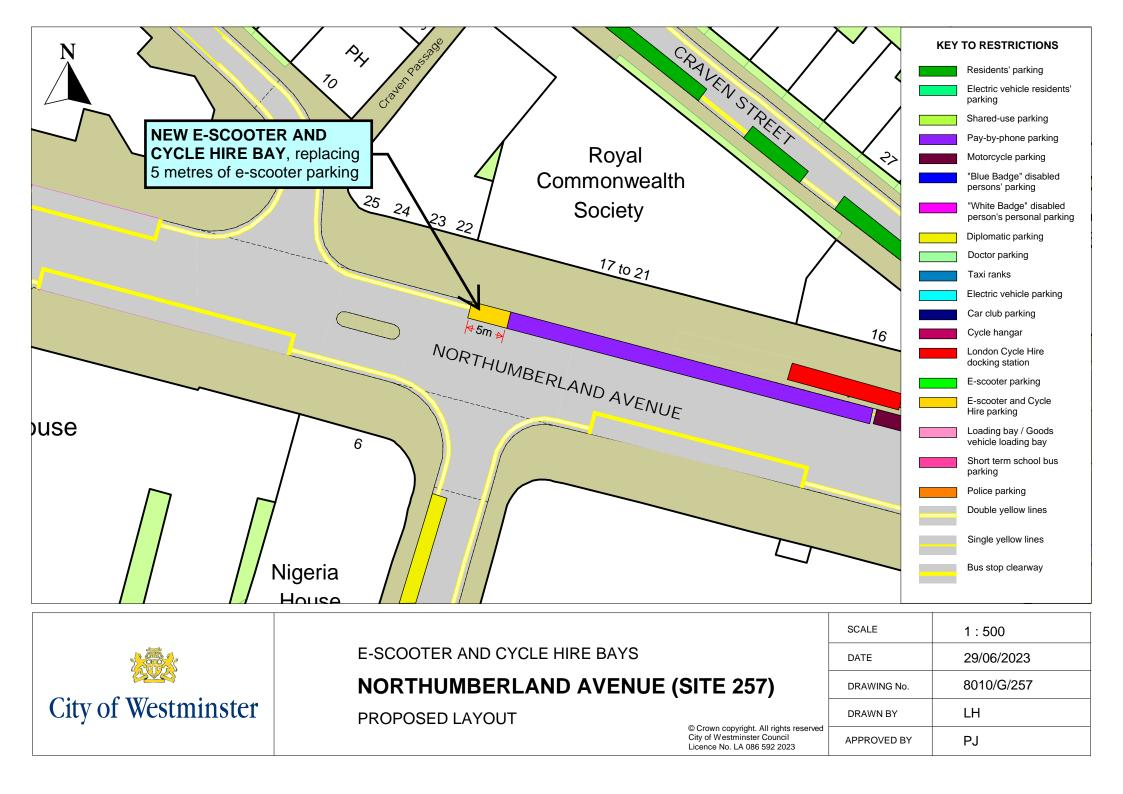


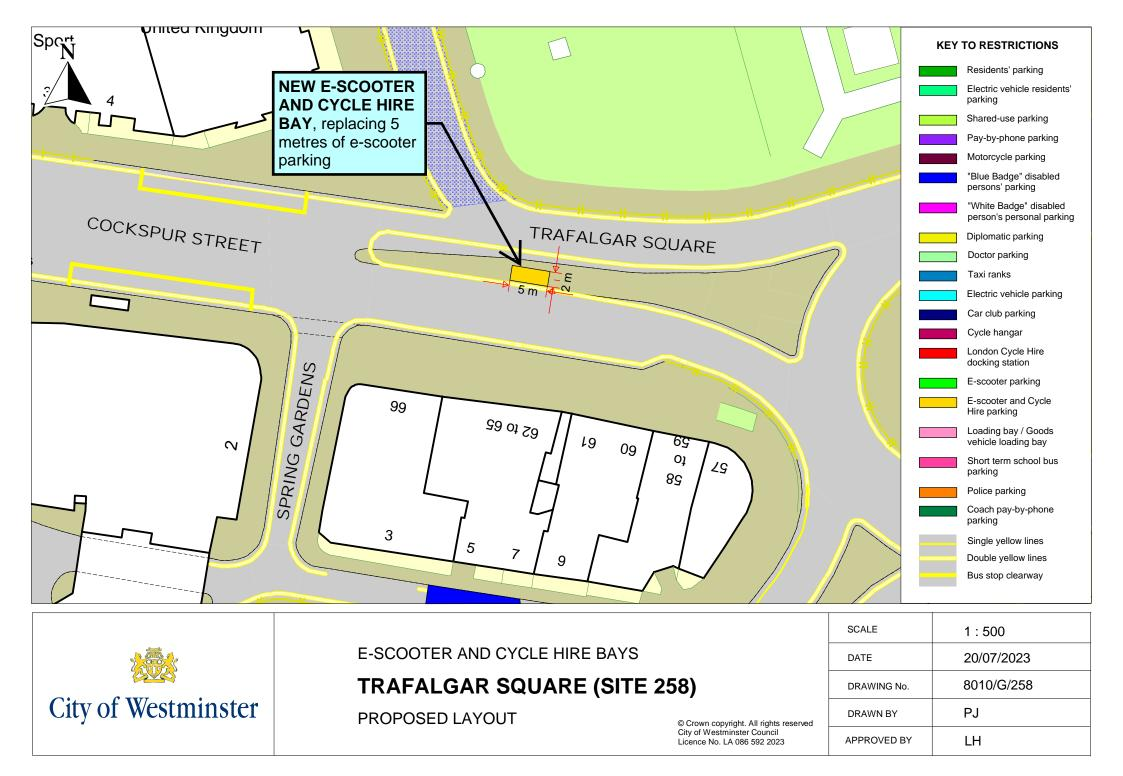


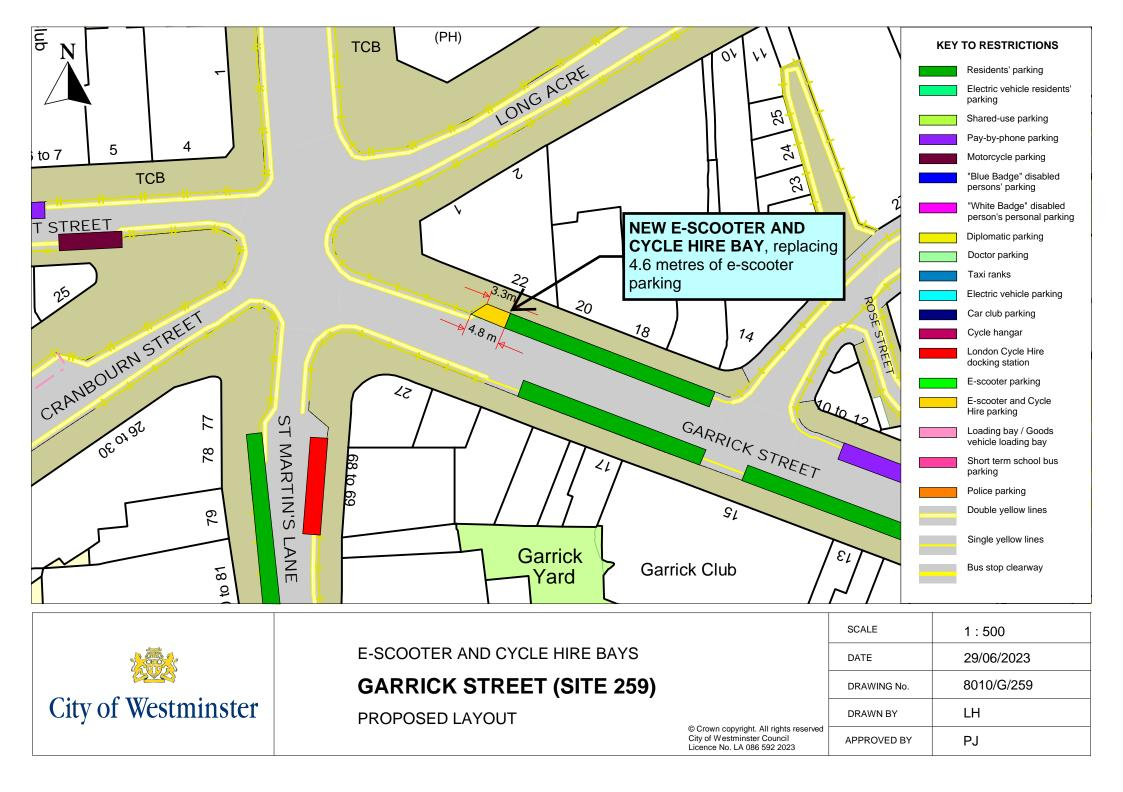
© Crown copyright. All rights reserved City of Westminster Council Licence No. LA 086 592 2023

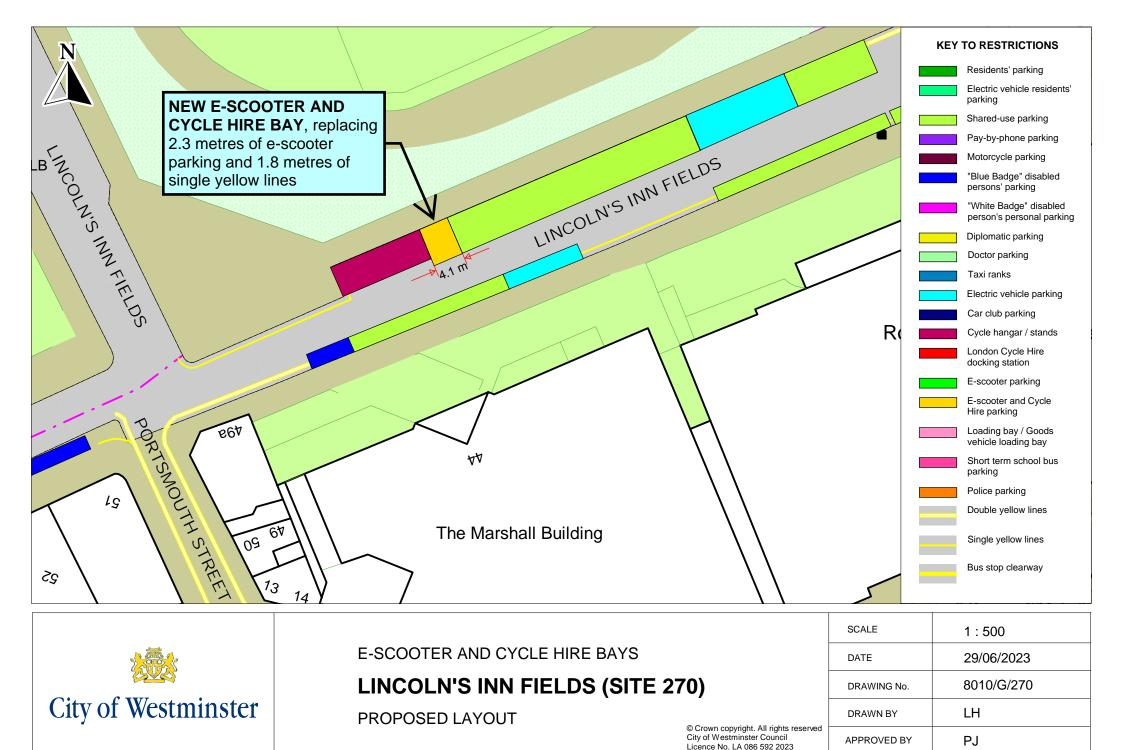
APPROVED BY

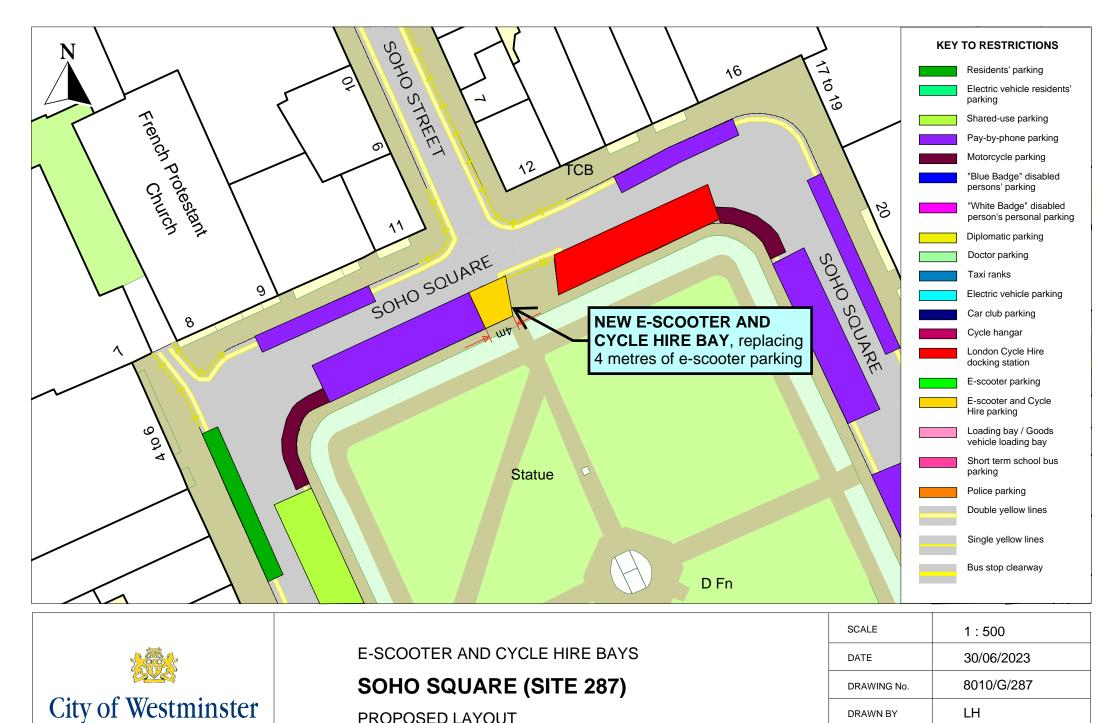
LH











LH

PJ

DRAWN BY

APPROVED BY

© Crown copyright. All rights reserved City of Westminster Council

Licence No. LA 086 592 2023

PROPOSED LAYOUT

